

Morris Pesin Drive Corridor + Waterfront Future Vision Morris Pesin Drive Gateway

The entry to the Morris Pesin Drive Corridor is transformed into a welcoming and pedestrian-friendly gateway to Liberty State Park's southern waterfront.



What would make a more welcoming park entrance?

Please share your thoughts on a post-it note here:

- More focus on park spaces...
- Clearer views to the water...

EXISTING **NEW PLANTING**

PLAY

GATHER

CIRCULATION

RECREATION





-- QUESTION: What do you think of this vision for the Morris Pesin Dr. Gateway? Is there anything you want to change?

Station









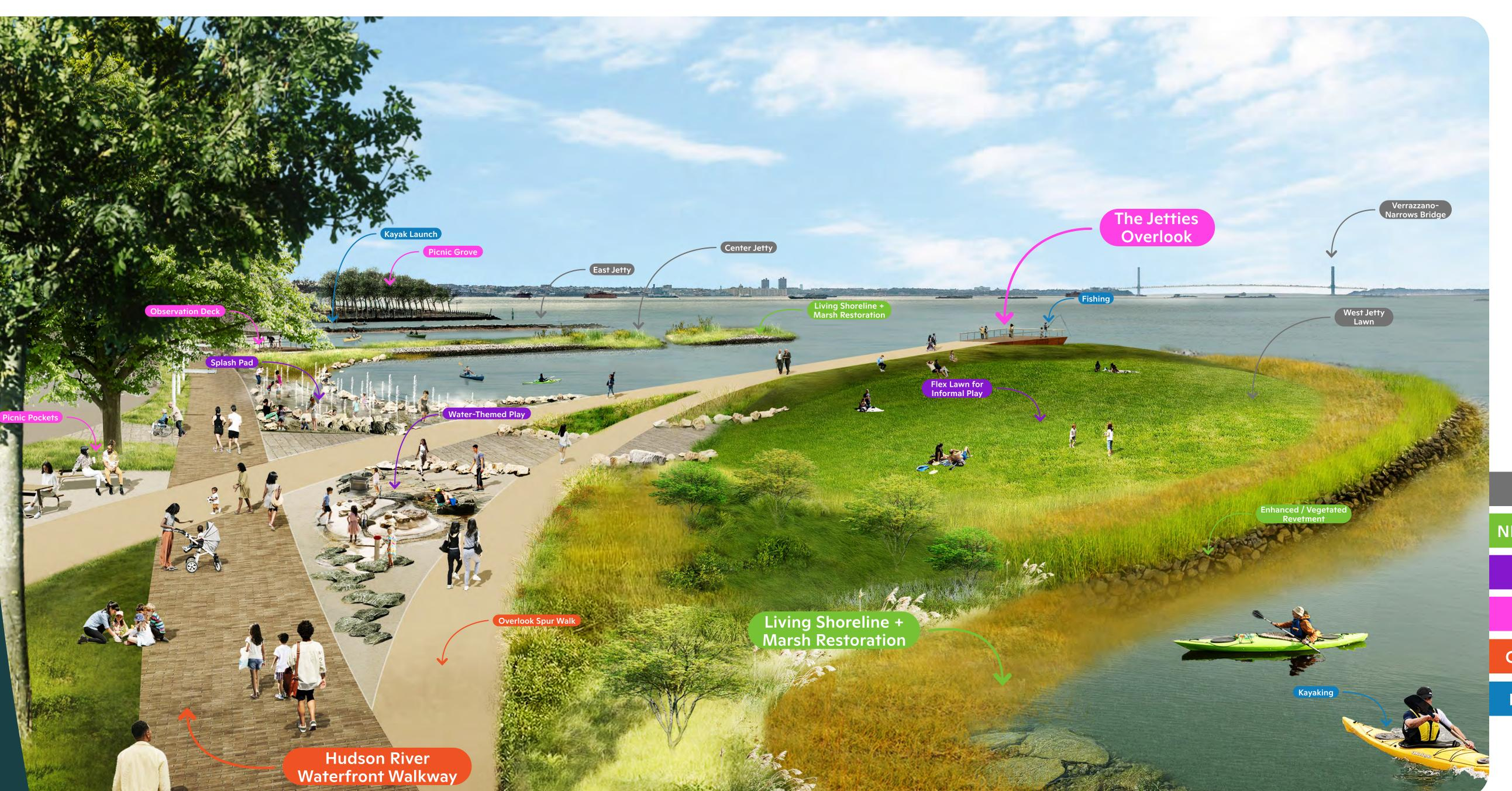
Morris Pesin Drive Corridor + Waterfront Future Vision The Jetties

The Jetties welcome visitors to experience LSP's waterfront in new and exciting ways, with interactive water-themed play, living shorelines, and a kayak launch.


How would you like to interact with The Jetties waterfront? Please share your thoughts on a post-it note here:

- Opportunities for water-themed play...
- New ways to experience the waterfront...

EXISTING **NEW PLANTING** PLAY GATHER **CIRCULATION** RECREATION



SOUTH COVE MORRIS PESIN DRIVE North CAVEN POINT



Station

-- QUESTION: What do you think of this vision for The Jetties? Is there anything you want to change? -







Morris Pesin Drive Corridor + Waterfront Future Vision Nature Center Trail

The Nature Center Trail features new educational and observation zones that connect the Nature Center with the Jetties across the Richard J. Sullivan Natural Area.



What do you want to encounter along an enhanced nature trail?

Please share your thoughts on a post-it note here:

- Observation and bird watching areas...
- Educational signage...


EXISTING

NEW PLANTING

CIRCULATION

RECREATION





-- QUESTION: What do you think of this vision for a Nature Center Trail? Is there anything you want to change? --

Station









Morris Pesin Drive Corridor + Waterfront Future Vision Athletics Hub Fields

The Athletics Hub is the future home of new athletic fields to support active recreation and sports programs for all Liberty State Park users and visitors to enjoy.

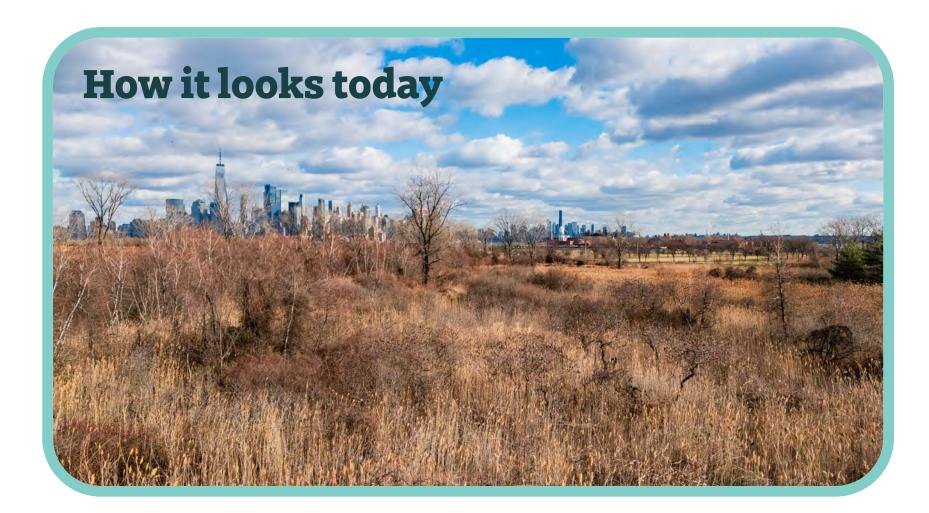
Hub fields at LSP?

Daily walks at the track...

Family pick-up games...

Please share your thoughts on a post-it note here :





-- QUESTION: What do you think of this vision for the Athletics Hub Fields? Is there anything you want to change? --

Station









Morris Pesin Drive Corridor + Waterfront Future Vision

The Athletics Hub Trail + Courts meander between the Athletics Hub Fields and The Interior, featuring a series of trails, active recreation programs, and nature play.

Athletics Hub Trail + Courts

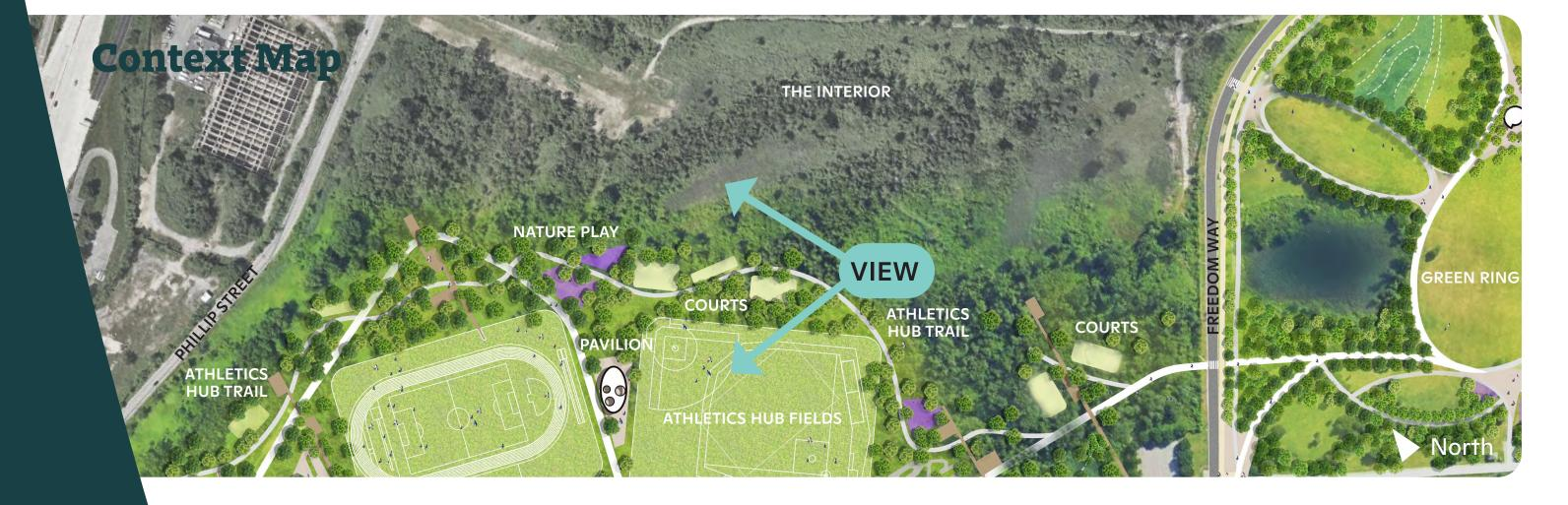



What would you like to do and see in this recreation zone?

Please share your thoughts on a post-it note here:

- Court sports surrounded by nature...
- Cross-country trails with views to The Interior...

EXISTING NEW PLANTING PLAY GATHER **CIRCULATION RECREATION**





-- QUESTION: What do you think of this vision for the Athletics Hub Trail + Courts? Is there anything you want to change? --

Station









Morris Pesin Drive Corridor + Waterfront Future Vision Hudson River Waterfront Walk

Vaterfront Walkway

The vision for the Hudson River Waterfront Walkway reimagines the experience at the water's edge with more shade and waterfront overlooks to enhance views.

What would enhance your experience at the waterfront?

Please share your thoughts on a post-it note here:

- More shade along the waterfront path...
- Flexible use of Great Lawn spaces...

EXISTING **NEW PLANTING PLAY** GATHER Waterfront **CIRCULATION RECREATION**

CHARD J. SULLIVAN NATURAL AREA SOUTH COVE **CRESCENT FIELD** HUDSON RIVER WATERFRONT WALKWAY VIEW OVERLOOK STATUE OF LIBERTY



-- QUESTION: What do you think of this vision for the Hudson River Waterfront Walk? Is there anything you want to change?

Station











Morris Pesin Drive Corridor + Waterfront Future Vision What are we missing?

The programs and designs shared here are part of a Master Plan to guide a Future Vision for the Morris Pesin Drive Corridor + Waterfront at Liberty State Park.

Is there anything else you want to share about the Morris Pesin Drive Corridor + Waterfront Future Vision? Please use this space below to share other comments or considerations for the Master Plan:

Please share your thoughts on a post-it note here :

Station







