

**Appendix E- Public Notification** 



**Property Owner and Government Entity Notifications** 

# Re: Application Submitted by:

Ocean Wind LLC

Regarding Property at:

Block 1001 / Lots 4.06, 4.05, 4.02

Block 1000/ Lot 1

Block 100 / Lots 1.05, 1.06, 1.07, 20.02

Block 101/ Lot 1.02

Township of Lacey, Ocean County, New Jersey

And

Block 41 / 43

Township of Ocean, Ocean County, New Jersey 08758

And

Block 1750/ Lot 1

Berkeley Township, Ocean County, New Jersey

And

Block 3500/ Lot 1

Block 611.11/ Lot 137, 145

City of Ocean City, Cape May County, New Jersey

And

Block 479 / Lot 76

Upper Township, Cape May County, New Jersey

To Whom This May Concern,

This letter is to provide you with legal notification that a Flood Hazard Area (FHA) Individual Permit (IP), Freshwater Wetlands (FWW) IP, Waterfront Development (WFD) In-Water and Coastal Area Facilities Resource Area (CAFRA) IP, Coastal Wetlands IP and Tidelands Utility and Dredging License Application will be submitted to the New Jersey Department of Environmental Protection (NJDEP) Division of Land Resources Protection for the site shown on the enclosed plan(s). A brief description of the proposed project follows.

Ocean Wind LLC (Ocean Wind), a subsidiary of Ørsted Wind Power North America LLC (Ørsted), is developing the Ocean Wind 1 Offshore Wind Farm (OCW01) Project (OCW01 or Project) pursuant to the Bureau of Ocean Energy Management (BOEM) requirements for the commercial lease of submerged lands for renewable energy development on the outer continental shelf (Lease Area OCS-A0498). Ocean Wind intends to develop, build, operate, and own (through one or more affiliated special purpose entities) a utility-scale offshore wind farm located approximately 15 miles off the coast of New Jersey within the OCS-A 0498 Lease area (the "Project"). As a part of Project development, Ocean Wind is looking to best utilize the available points of interconnection to the onshore grid. The onshore export cables, substations, and grid connections are intended to be located in Ocean and Cape May Counties, New Jersey. As part of the studies to support the feasibility of this onshore interconnection, Ocean Wind is submitting an application for FHA IP, FWW IP, WFD/CAFRA IP and Tidelands Utility and Dredging License Application for the above parcels.

The complete permit application package can be reviewed at either the municipal clerk's office in the municipality in which the site subject to the application is located, or by appointment at the Department's Trenton Office. The Department of Environmental Protection welcomes comments and any information that you may provide concerning the proposed development and site. *Please submit your written comments within 15 calendar days of receiving this letter to:* 

New Jersey Department of Environmental Protection
Division of Land Use Regulation
P.O. Box 420, Code 501-02A Trenton, New Jersey 08625
Attn: Berkely Township, Upper Township, City of Ocean City, Ocean Township, Township of Lacey Supervisors

If you have any questions about the application, you can contact me at Ocean Wind directly, at the address below.

Sincerely,
HDR Engineering, Inc.

\*\*Dave Brizzolara\*\*
Dave Brizzolara

\*\*Professional Wetlands Scientist\*\*

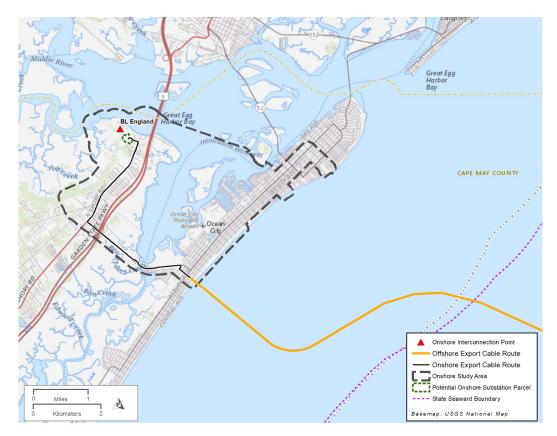


Figure 1. BL England USGS Project location map

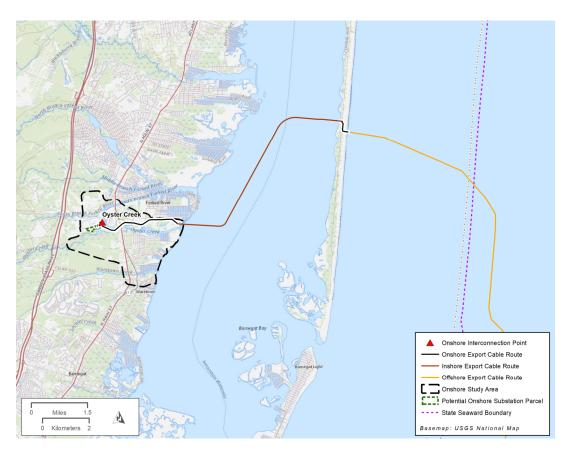


Figure 2. Oyster Creek USGS Project location map



July 25, 2022

#### Dear Landowner:

I am writing to provide you with an update regarding the Ocean Wind 1 Project, New Jersey's first offshore wind farm being brought to New Jersey by Ørsted and PSEG. Located approximately 15 miles off the coast of southern New Jersey, Ocean Wind 1 is an 1,100 MW offshore wind farm with enough capacity to power more than 500,000 homes. Ocean Wind 1 will provide clean and reliable energy, local jobs, and infrastructure enhancements to the state helping to bring to fruition New Jersey's vision for becoming a world-class leader in the development of the offshore wind industry.

As described in the enclosed letter, we are providing you with notification of our intent to submit an application for several land-use permits with the New Jersey Department of Environmental Protection (NJDEP) Division of Land Resources Protection, including a Flood Hazard Area (FHA) Individual Permit (IP), Freshwater Wetlands (FWW) IP, Waterfront Development (WFD) In-Water and Upland and Coastal Area Facilities Resource Area (CAFRA) IP, Coastal Wetlands IP and Tidelands Utility and Dredging License Application.

In our application to the NJDEP, our qualified experts have written compliance statements to ensure the project conforms to all applicable regulatory requirements, while minimizing impacts to the community and the environment. We are requesting that NJDEP review and subsequently, issue a permit approval.

Please contact me via email at info@oceanwind.com with any questions you may have regarding this letter or the development of our Ocean Wind I wind farm. You can also visit our website, www.oceanwind.com for more information.

Sincerely,

## **Tom Suthard**

Stakeholder Relations Manager, New JerseyØrsted Offshore North America



**Notice for Installation of Submarine Cables** 



July 27, 2022

Re: Application Submitted by:

Ocean Wind LLC

Regarding Property at:

Block 1001 / Lots 4.06, 4.05, 4.02

Block 1000/ Lot 1

Block 100 / Lots 1.05, 1.06, 1.07, 20.02

Block 101/ Lot 1.02

Township of Lacey, Ocean County, New Jersey

And

Block 41 / 43

Township of Ocean, Ocean County, New Jersey 08758

And

Block 1750/ Lot 1

Berkeley Township, Ocean County, New Jersey

And

Block 3500/ Lot 1

Block 611.11/ Lot 137, 145

City of Ocean City, Cape May County, New Jersey

And

Block 479 / Lot 76

Upper Township, Cape May County, New Jersey

To Whom This May Concern,

This letter is to provide you with legal notification that a Flood Hazard Area (FHA) Individual Permit (IP), Freshwater Wetlands (FWW) IP, Waterfront Development (WFD) In-Water and Coastal Area Facilities Resource Area (CAFRA) IP, Coastal Wetlands IP and Tidelands Utility and Dredging License Application will be submitted to the New Jersey Department of Environmental Protection (NJDEP) Division of Land Resources Protection for the site shown on the enclosed plan(s). A brief description of the proposed project follows.

Ocean Wind LLC (Ocean Wind), a subsidiary of Ørsted Wind Power North America LLC (Ørsted), is developing the Ocean Wind 1 Offshore Wind Farm (OCW01) Project (OCW01 or Project) pursuant to the Bureau of Ocean Energy Management (BOEM) requirements for the commercial lease of submerged lands for renewable energy development on the outer continental shelf (Lease Area OCS-A0498). Ocean Wind intends to develop, build, operate, and own (through one or more affiliated special purpose entities) a utility-scale offshore wind farm located approximately 15 miles off the coast of New Jersey within the OCS-A 0498 Lease area (the "Project"). As a part of Project development, Ocean Wind is looking to best utilize the available points of interconnection to the onshore grid. The onshore export cables, substations, and grid connections are intended to be located in Ocean and Cape May Counties, New Jersey. As part of the studies to support the feasibility of this onshore interconnection, Ocean Wind is submitting an application for FHA IP, FWW IP, WFD/CAFRA IP and Tidelands Utility and Dredging License Application for the above parcels.

The complete permit application package can be reviewed at either the municipal clerk's office in the municipality in which the site subject to the application is located, or by appointment at the Department's Trenton Office. The Department of Environmental Protection welcomes comments and any information that you may provide concerning the proposed development and site.



## Please submit your written comments within 15 calendar days of receiving this letter to:

New Jersey Department of Environmental Protection
Division of Land Use Regulation
P.O. Box 420, Code 501-02A Trenton, New Jersey 08625
Attn: Berkely Township, Upper Township, City of Ocean City, Ocean Township, Township of Lacey Supervisors

If you have any questions about the application, you can contact me at Ocean Wind directly, at the address below.

Sincerely,
HDR Engineering, Inc.

Dave Brizzolara

Dave Brizzolara

Professional Wetlands Scientist



July 27, 2022

### To Whom it May Concern:

I am writing to provide you with an update regarding the Ocean Wind 1 Project, New Jersey's first offshore wind farm being brought to New Jersey by Ørsted and PSEG. Located approximately 15 miles off the coast of southern New Jersey, Ocean Wind 1 is an 1,100 MW offshore wind farm with enough capacity to power more than 500,000 homes. Ocean Wind 1 will provide clean and reliable energy, local jobs, and infrastructure enhancements to the state helping to bring to fruition New Jersey's vision for becoming a world-class leader in the development of the offshore wind industry.

As described in the enclosed letter, we are providing you with notification of our intent to submit an application for several land-use permits with the New Jersey Department of Environmental Protection (NJDEP) Division of Land Resources Protection, including a Flood Hazard Area (FHA) Individual Permit (IP), Freshwater Wetlands (FWW) IP, Waterfront Development (WFD) In-Water and Upland and Coastal Area Facilities Resource Area (CAFRA) IP, Coastal Wetlands IP and Tidelands Utility and Dredging License Application.

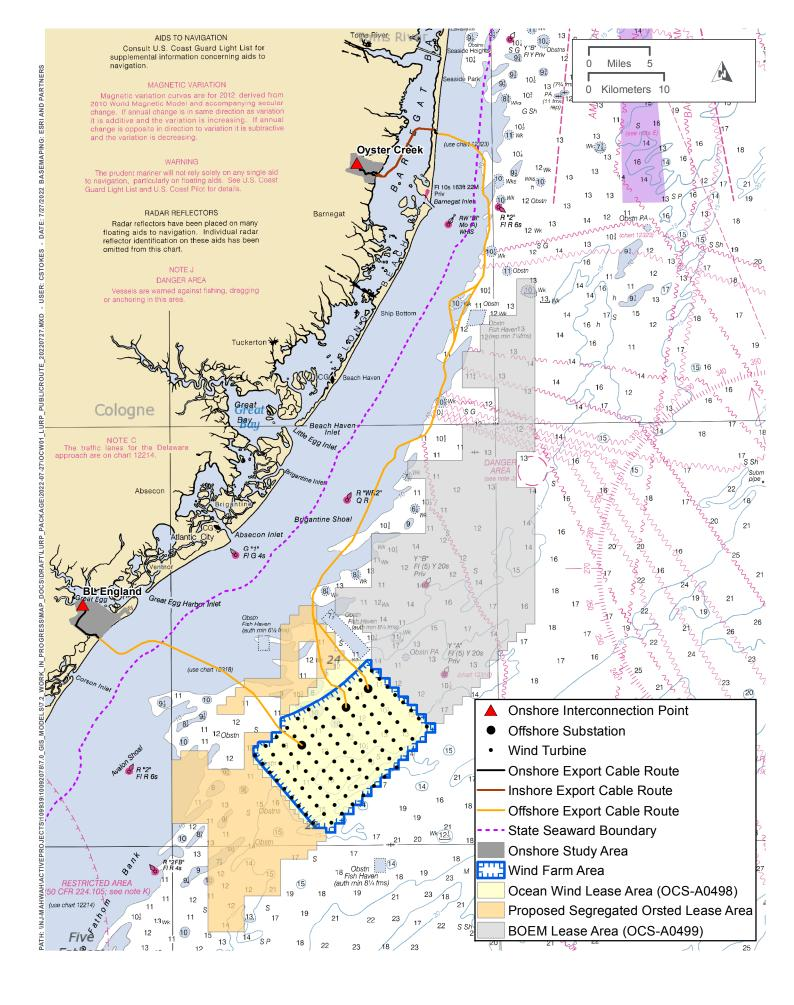
In our application to the NJDEP, our qualified experts have written compliance statements to ensure the project conforms to all applicable regulatory requirements, while minimizing impacts to the community and the environment. We are requesting that NJDEP review and subsequently, issue a permit approval.

Please contact me via email at info@oceanwind.com with any questions you may have regarding this letter or the development of our Ocean Wind I wind farm. You can also visit our website, www.oceanwind.com for more information.

Sincerely,

## **Tom Suthard**

Stakeholder Relations Manager, New JerseyØrsted Offshore North America





**Permit Package Municipality Mailing Mail Receipts** 





**Government Entity Certified Mail Receipts** 

#### U.S. Postal Service™ **CERTIFIED MAIL® RECEIPT** CERTIFIED MAIL® RECEIPT Domestic Mail Only 0880 Domestic Mail Only 8 For delivery information, visit our website at www.usps.com® For delivery information, visit our website at www.usps.com 5 Certified Mail Fee L Extra Services & Fees (check box, add fee as appropriate) Extra Services & Fees (check box, add fee as appropriate) Return Receipt (hardcopy) пι Return Receipt (hardcopy) Postmark Return Receipt (electronic) Postmark Return Receipt (electronic) Certified Mail Restricted Delivery Here Here Certified Mail Restricted Delivery Adult Signature Required Adult Signature Required Adult Signature Restricted Delivery \$ Adult Signature Restricted Delivery \$ 0470 Manageragorass. Postage 047 James M. Oris Veronica Laureigh Berkeley Township Planning Board **Lacey Township Clerk** 디디 627 Pinewald-Keswick Road 818 Lacey Road 201 P.O. Box B Forked River, NJ 08731 Bayville, NJ 08721 PS Form 3800, April 2015 PSN 7530-02-000-9047 U.S. Postal Service™ U.S. Postal Service™ **CERTIFIED MAIL® RECEIPT CERTIFIED MAIL® RECEIPT** Domestic Mail Only Domestic Mail Only . 80 For delivery information, visit our website at www.usps.com® For delivery information, visit our website at www.usps.com® S Ŋ Certified Mail Fee Extra Services & Fees (check box, add fee as appropriate) Extra Services & Fees (check box, add fee as appropriate) Return Receipt (hardcopy) Return Receipt (hardcopy) lпц Return Receipt (electronic) Return Receipt (electronic) Postmark Postmark Certifled Mail Restricted Delivery Certified Mail Restricted Delivery Here Here Adult Signature Required Adult Signature Required Adult Signature Restricted Delivery \$ Adult Signature Restricted Delivery \$ MARKOTHIJOTAS Distribution of the 170 ostage Postage Beverly M. Carle Berkeley Township Clerk Louis Fischer Πu 627 Pinewald-Keswick Road Ocean Township Construction Official ru P.O. Box B 50 Railroad Avenue Bayville, NJ 08721 Waretown, NJ 08758 rse for Instructions PS Form 3800, April 2015 PSN 7530-02-000-90 U.S. Postal Service™ U.S. Postal Service™ CERTIFIED MAIL® RECEIPT **CERTIFIED MAIL® RECEIPT** 59 Domestic Mail Only Domestic Mail Only 08 For delivery information, visit our website at www.usps.com® For delivery information, visit our website at www.usps.com\* 80 L Certified Mail Fee ப Certified Mail Fee Extra Services & Fees (check box, add fee as appropriate) Extra Services & Fees (check box, add fee as appropriate) Return Receipt (hardcopy) Return Receipt (hardcopy) Return Receipt (electronic) Postmark ш Postmark Return Receipt (electronic) Certified Mail Restricted Delivery Here Here Certified Mail Restricted Delivery Adult Signature Required Adult Signature Required Adult Signature Restricted Delivery \$ Adult Signature Restricted Delivery \$ 0470 Postage WOOMED WILLIAMS MUMBULATOTAS Postage Susan Connor Anthony M. Agliata, Director Lacey Township Planning Board ш Ocean County Planning Board ги 818 Lacey Road ru 129 Hooper Ave. ш Forked River, NJ 08731 Toms River, NJ 08754 PS Form 3800, April 2015 PSN 7530-02-000-9047

**U.S. Postal Service™** 

_	CERTIFIED MAIL® RECEIPT  Domestic Mail Only	<u></u>	CERTIFIED MAIL® RECEIPT
103		占	For delivery information, visit our website at www.usps.com®.
2	For delivery information, visit our website at www.usps.com*	- L	OFF CIAL USE
470 0005 7756	Certified Mail Fee \$ Extra Services & Fees (check box, add fee as appropriate)    Return Receipt (hardcopy) \$   Return Receipt (electronic) \$   Certified Mail Restricted Delivery \$   Adult Signature Required \$   Adult Signature Restricted Delivery \$   Postage	10 000 117	Certified Mail Fee  \$ Extra Services & Fees (check box, add fee as appropriate)    Return Receipt (hardcopy)
<b>H D</b>	Will Morey	10	Neil Byrne
밉	Cape May County Planning Board 4 Moore Rd.	띪	Ocean City Construction Official
702	Cape May Court House, NJ 08210	70.5	115 E. 12th Street  Ocean City, NJ 08226
			Ocean Only, NJ 08226
	PS Form 3800, April 2015 Pair 7550 Gross 100	, _	a for Instruction
97	U.S. Postal Service™ CERTIFIED MAIL® RECEIPT  Domestic Mail Only	123	U.S. Postal Service <sup>™</sup> CERTIFIED MAIL® RECEIPT  Domestic Mail Only
밁	For delivery information, visit our website at www.usps.com®.	멹	For delivery information, visit our website at www.usps.com
5	OFF CALUSE	75	OFFIC AL USE
117	Certified Mail Fee	념	\$ Extra Services & Fees (check box, add fee as appropriate)
п	Extra Services & Fees (check box, add fee as appropriate)  Return Receipt (hardcopy)	П	Return Receipt (hardcopy) \$
	☐ Return Receipt (electronic) \$ Postmark ☐ Certified Mall Restricted Delivery \$ Here	H	Return Receipt (electronic) \$ Postmark  Certified Mall Restricted Delivery \$ Here
=	Adult Signature Required \$		Adult Signature Required \$Adult Signature Restricted Delivery \$
밁	Postage	뭄	Postage ************************************
10	Todd Crouse	占	Dory Cooper
ru	Berkeley Township Environmental Commission	ги	Upper Township Construction Official
밉	627 Pinewald-Keswick Road P.O. Box B		2100 Tuckahoe Road Petersburg, NJ 08270
7	Bayville, NJ 08721	2	
	PS Form 3800, April 2015 FSS 7050 02 505 500		PS Form 3800, April 2015 PSN 7530-02-000-9041
196	U.S. Postal Service™ CERTIFIED MAIL® RECEIPT  Domestic Mail Only	900	U.S. Postal Service™ CERTIFIED MAIL® RECEIPT  Domestic Mail Only
5	For delivery information, visit our website at www.usps.com	冒	For delivery information, visit our website at www.usps.com®
52	OFF CIAL USE  Certified Mail Fee	75	Certified Mail Fee
3	\$	H	\$ /5/ /45/4. \7
ru l	Extra Services & Fees (check box, add fee as appropriate)  Return Receipt (hardcopy)	m	Extra Services & Fees (check box, add fee as appropriate)  Return Receipt (hardcopy)
	Return Receipt (electronic) \$ Postmark Certified Mail Restricted Delivery \$ Here	启	Return Receipt (electronic) \$ Postmark Certified Mall Restricted Delivery \$ Here
5	Adult Signature Required \$ Adult Signature Restricted Delivery \$	=	Adult Signature Required  Adult Signature Restricted Delivery \$  Postage
다	Postage Postage	冒	Postage
10	Diane B. Ambrosio, RMC	古	Donald Lippincott, Jr., Chairman
ги	Ocean Township Clerk	ru	Ocean Township Planning Board
702	50 Railroad Avenue	김	50 Railroad Avenue
Γ-	Waretown, NJ 08758	1~	Waretown, NJ 08758
	PS Form 3800, April 2015 PSN 7530-02-000-9047 See Reverse for Instructions		PS Form 3800, April 2015 PSN 7530-02-000-9047 See Heverse for Instruction
			The state of the s

U.S. Postal Service™

U.S. Postal Service™

U.S. Postal Service™ CERTIFIED MAIL® RECEIPT Domestic Mail Only	U.S. Postal Service <sup>™</sup> CERTIFIED MAIL® RECEIPT Domestic Mail Only
For delivery Information, visit our website at www.usps.com®.  OFFCAUSE  Certified Mail Fee  \$ Extra Services & Fees (check box, add fee as appropriate)  Return Receipt (alectronic) \$ Return Receipt (alectronic) \$ Adult Signature Required  Adult Signature Required  Adult Signature Restricted Delivery \$ Postage  Melissa Rasner  Ocean City Clerk  861 Asbury Avenue  Ocean City, NJ 08226	For delivery information, visit our website at www.usps.com  Certified Mall Fee  \$ Extra Services & Fees (check box, add fee as appropriate)  Return Receipt (hardcopy)  Return Receipt (electronic)  Adult Signature Required  Adult Signature Restricted Delivery \$  Adult Signature Restricted Delivery \$  Postage  \$ S. John Loeper, Chair  Ocean City Planning Board  115 E. 12th Street  Ocean City, NJ 08226
U.S. Postal Service TM CERTIFIED MAIL® RECEIPT Domestic Mail Only  For delivery information, visit our website at www.usps.com® Certified Mail Fee  Extra Services & Fees (check box, add fee as appropriate) Return Receipt (hardcopy) Return Receipt (electronic) Return Receipt (electronic) Certified Mail Restricted Delivery \$ Adult Signature Required Adult Signature Restricted Delivery \$ Postage  Barbara L. Young Upper Township Clerk 2100 Tuckahoe Road Petersburg, NJ 08270	U.S. Postal Service <sup>TM</sup> CERTIFIED MAIL® RECEIPT Domestic Mail Only  For delivery information, visit our website at www.usps.com  Certified Mail Fee  SEXTRA Services & Fees (check box, add fee as appropriate) Return Receipt (hardcopy) Return Receipt (electronic) Certified Mell Restricted Delivery Adult Signature Required Adult Signature Restricted Delivery \$ Postage  Postage  Figure 100 Tuckahoe Road Petersburg, NJ 08270
U.S. Postal Service CERTIFIED MAIL® RECEIPT  Domestic Mail Only  For delivery information, visit our website at www.usps.com  OFF CALUSE  Certified Mail Fee  \$  Extra Services & Fees (check box, add fee as appropriate)  Return Receipt (hardcopy)  Return Receipt (hardcopy)  Return Receipt (hardcopy)  Return Receipt (electronic)  Adult Signature Required  Adult Signature Required  Adult Signature Restricted Delivery \$  Postage  T  Donald Lippincott, Jr., Chairman  Ocean Township Environmental Commission  50 Railroad Avenue  Waretown, NJ 08758	U.S. Postal Service*  CERTIFIED MAIL® RECEIPT  Domestic Mail Only  For delivery information, visit our website at www.usps.com*  Certified Mail Fee  Extra Services & Fees (check box, add fee as appropriate)  Return Receipt (nectronic)  Return Receipt (electronic)  Certified Mail Restricted Delivery \$  Adult Signature Required  Adult Signature Restricted Delivery \$  Postage  Anthony Cirz  Berkeley Township Construction Official  627 Pinewald-Keswick Road  P.O. Box B  Bayville, NJ 08721

U.S. Postal Service™  CERTIFIED MAIL® RECEIPT  Domestic Mail Only  For delivery information, visit our website at www.usps.com®	U.S. Postal Service™ CERTIFIED MAIL® RECEIPT  Domestic Mail Only
For delivery information, visit our website at www.usps.com®	For delivery information, visit our website at www.usps.com®
Certified Mail Fee  Strra Services & Fees (check box, add fee as appropriate)  Return Receipt (hardcopy)  Return Receipt (electronic)  Certified Mail Restricted Delivery  Adult Signature Required  Adult Signature Restricted Delivery \$	Certified Mail Fee  \$ Extra Services & Fees (check box, add fee as appropriate)  Return Receipt (hardcopy)  Return Receipt (electronic)  Certified Mall Restricted Delivery  Adult Signature Required  Adult Signature Restricted Delivery \$
Postage MANAGARMONS / C	Postage (MANIELENZONA)
Richard Bernardini, Chairman	Christine Raabe, District Director
Ocean City Environmental Commission  115 E, 12th Street	Ocean County Soil Conservation District
□ Ocean City, NJ 08226	714 Lacey Road
C occasi only, no occasi	Forked River, NJ 08731
PS Form 3800, April 2015 PSN 7530-02-000-9047 See Reverse for Instructions	PS Form 3800, April 2015 PS9 7590-02-000-9047
U.S. Postal Service™ CERTIFIED MAIL® RECEIPT  Domestic Mail Only	U.S. Postal Service™  CERTIFIED MAIL® RECEIPT  Domestic Mail Only
CERTIFIED MAIL® RECEIPT  Domestic Mail Only  For delivery information, visit our website at www.usos.cam®	CERTIFIED MAIL® RECEIPT
CERTIFIED MAIL® RECEIPT Domestic Mail Only  For delivery information, visit our website at www.usps.com®.  OFFICIAL USE	CERTIFIED MAIL® RECEIPT  Domestic Mail Only  For delivery information, visit our website at www.usps.com  OFFICIAL USE
CERTIFIED MAIL® RECEIPT Domestic Mail Only  For delivery information, visit our website at www.usps.com®  OFFICIAL USE  Certified Mail Fee	CERTIFIED MAIL® RECEIPT  Domestic Mail Only  For delivery information, visit our website at www.usps.com  OFFICIAL USE  Certified Mail Fee
CERTIFIED MAIL® RECEIPT  Domestic Mail Only  For delivery information, visit our website at www.usps.com®  OFFICIAL USE  Certified Mail Fee  \$ Extra Services & Fees (check box, add fee as appropriate)	CERTIFIED MAIL® RECEIPT  Domestic Mail Only  For delivery information, visit our website at www.usps.com  OFFCIAL USE  Certified Mail Fee  \$ Extra Services & Fees (check box, add fee as appropriate)
CERTIFIED MAIL® RECEIPT  Domestic Mail Only  For delivery information, visit our website at www.usps.com®  OFFICIAL USE  Certified Mail Fee  \$ Extra Services & Fees (check box, add fee as appropriate)  Return Receipt (hardcopy)  Return Receipt (hardcopy)  Return Receipt (alextropic)	CERTIFIED MAIL® RECEIPT  Domestic Mail Only  For delivery information, visit our website at www.usps.com  OFFCALUSE  Certified Mail Fee  Extra Services & Fees (check box, add fee as appropriate)  Return Receipt (electronic)  Return Receipt (electronic)  Postmark
CERTIFIED MAIL® RECEIPT  Domestic Mail Only  For delivery information, visit our website at www.usps.com  OFFICIAL USE  Certified Mail Fee  Extra Services & Fees (check box, add fee as appropriate)  Return Receipt (hardcopy)  Return Receipt (electronic)  Return Receipt (electronic)  Certified Mail Restricted Delivery  Postmark  Here	CERTIFIED MAIL® RECEIPT  Domestic Mail Only  For delivery information, visit our website at www.usps.com  Certified Mail Fee  \$  Extra Services & Fees (check box, add fee as appropriate)    Return Receipt (electronic)
CERTIFIED MAIL® RECEIPT  Domestic Mail Only  For delivery information, visit our website at www.usps.com  OFFICIAL USE  Certified Mail Fee  \$ Extra Services & Fees (check box, add fee as appropriate)  Return Receipt (hardcopy)  Return Receipt (electronic)  Certified Mail Restricted Delivery \$  Adult Signature Restricted Delivery \$	CERTIFIED MAIL® RECEIPT  Domestic Mail Only  For delivery information, visit our website at www.usps.com  OFFCALUSE  Certified Mail Fee  \$  Extra Services & Fees (check box, add fee as appropriate)  Return Receipt (fardcopy)  Return Receipt (electronic)  Certified Mail Restricted Delivery  Adult Signature Required  Adult Signature Restricted Delivery \$
CERTIFIED MAIL® RECEIPT  Domestic Mail Only  For delivery information, visit our website at www.usps.com  Certified Mail Fee  Stra Services & Fees (check box, add fee as appropriate)  Return Receipt (hardcopy)  Return Receipt (electronic)  Certified Mail Restricted Delivery  Adult Signature Required  Adult Signature Restricted Delivery \$  Postage	CERTIFIED MAIL® RECEIPT  Domestic Mail Only  For delivery information, visit our website at www.usps.com  Certified Mail Fee  Stra Services & Fees (check box, add fee as eppropriate)  Return Receipt (electronic)  Return Receipt (electronic)  Adult Signature Required  Adult Signature Restricted Delivery \$  Adult Signature Restricted Delivery \$  Postage
CERTIFIED MAIL® RECEIPT  Domestic Mail Only  For delivery information, visit our website at www.usps.com  Certified Mail Fee  \$ Extra Services & Fees (check bax, add fee as appropriate)  Return Receipt (nardcopy)  Return Receipt (electronic)  Certified Mail Restricted Delivery \$  Adult Signature Restricted Delivery \$  Postage  Michael Kent, District Manager	CERTIFIED MAIL® RECEIPT  Domestic Mail Only  For delivery information, visit our website at www.usps.com  Certified Mail Fee  Extra Services & Fees (check box, add fee as appropriate)  Return Receipt (hardcopy)  Return Receipt (electronic) \$  Certified Mail Restricted Delivery \$  Adult Signature Restricted Delivery \$  Postage
CERTIFIED MAIL® RECEIPT  Domestic Mail Only  For delivery information, visit our website at www.usps.com  OFFICALUSE  Certified Mail Fee  \$ Extra Services & Fees (check box, add fee as appropriate)  Return Receipt (hardcopy)  Return Receipt (hardcopy)  Return Receipt (electronic)  Adult Signature Required  Adult Signature Required  Adult Signature Restricted Delivery \$  Postage  Michael Kent, District Manager  Cape Atlantic Soil Conservation District	CERTIFIED MAIL® RECEIPT  Domestic Mail Only  For delivery information, visit our website at www.usps.com  OFFCALUSE  Certified Mail Fee  \$  Extra Services & Fees (check box, add fee as appropriate)  Return Receipt (hardcopy)  Return Receipt (electronic)  Certified Mail Restricted Delivery  Adult Signature Required  Adult Signature Restricted Delivery \$  Postage  Ralph Cooper, Chair  Upper Township Environmental Commission
CERTIFIED MAIL® RECEIPT  Domestic Mail Only  For delivery information, visit our website at www.usps.com  Certified Mail Fee  Stra Services & Fees (check box, add fee as appropriate)  Return Receipt (nardcopy)  Return Receipt (slectronic)  Certified Mail Restricted Delivery \$  Adult Signature Required  Adult Signature Restricted Delivery \$  Postage  Michael Kent, District Manager  Cape Atlantic Soil Conservation District  6260 Old Harding Highway  Mays Landing N. L. Degge	CERTIFIED MAIL® RECEIPT  Domestic Mail Only  For delivery information, visit our website at www.usps.com  OFFCALUSE  Certified Mail Fee  \$ Extra Services & Fees (check box, add fee as appropriate)    Return Receipt (hardcopy)   Return Receipt (electronic) \$   Adult Signature Required \$   Adult Signature Restricted Delivery \$   Postage  Ralph Cooper, Chair  Upper Township Environmental Commission 2100 Tuckahoe Road
CERTIFIED MAIL® RECEIPT  Domestic Mail Only  For delivery information, visit our website at www.usps.com  OFFICIAL USE  Certified Mail Fee  \$ Extra Services & Fees (check box, add fee as appropriate)  Return Receipt (hardcopy)  Return Receipt (electronic)  Certified Mail Restricted Delivery \$  Here  Adult Signature Restricted Delivery \$  Postage  Michael Kent, District Manager  Cape Atlantic Soil Conservation District  6260 Old Harding Highway	CERTIFIED MAIL® RECEIPT  Domestic Mail Only  For delivery information, visit our website at www.usps.com  OFFCALUSE  Certified Mail Fee  \$ Extra Services & Fees (check box, add fee as appropriate)  Return Receipt (fardcopy)  Return Receipt (electronic)  Certified Mail Restricted Delivery \$  Adult Signature Required  Adult Signature Restricted Delivery \$  Postage  Ralph Cooper, Chair  Upper Township Environmental Commission  2100 Tuckahoe Road
CERTIFIED MAIL® RECEIPT  Domestic Mail Only  For delivery information, visit our website at www.usps.com  OFFICIAL USE  Certified Mail Fee  \$ Extra Services & Fees (check box, add fee as appropriate)  Return Receipt (hardcopy)  Return Receipt (hardcopy)  Adult Signature Required  Adult Signature Required  Adult Signature Restricted Delivery \$  Postage  Michael Kent, District Manager  Cape Atlantic Soil Conservation District 6260 Old Harding Highway  Mays Landing, NJ 08330	CERTIFIED MAIL® RECEIPT  Domestic Mail Only  For delivery information, visit our website at www.usps.com  OFFCALUSE  Certified Mail Fee  \$ Extra Services & Fees (check box, add fee as appropriate)  Return Receipt (factopy)  Return Receipt (electronic)  Certified Mall Restricted Delivery  Adult Signature Required  Adult Signature Restricted Delivery \$  Postage  Ralph Cooper, Chair  Upper Township Environmental Commission  2100 Tuckahoe Road  Petersburg, NJ 08270
CERTIFIED MAIL® RECEIPT  Domestic Mail Only  For delivery information, visit our website at www.usps.com  Certified Mail Fee  Stra Services & Fees (check box, add fee as appropriate)  Return Receipt (nardcopy)  Return Receipt (slectronic)  Certified Mail Restricted Delivery \$  Adult Signature Required  Adult Signature Restricted Delivery \$  Postage  Michael Kent, District Manager  Cape Atlantic Soil Conservation District  6260 Old Harding Highway  Mays Landing N. L. Degge	CERTIFIED MAIL® RECEIPT  Domestic Mail Only  For delivery information, visit our website at www.usps.com  OFFCALUSE  Certified Mail Fee  \$ Extra Services & Fees (check box, add fee as appropriate)    Return Receipt (hardcopy)   Return Receipt (electronic) \$   Adult Signature Required \$   Adult Signature Restricted Delivery \$   Postage  Ralph Cooper, Chair  Upper Township Environmental Commission 2100 Tuckahoe Road



NJDEP Pinelands Commission Certified Mailing Receipt

U.S. Postal Service<sup>™</sup> CERTIFIED MAIL® RECEIPT Domestic Mail Only For delivery information, visit our website at www.usps.com Certified Mail Fee Extra Services & Fees (check b
Return Receipt (hardcopy)
Return Receipt (electronic) 2022 Postmark Certified Mail Restricted Deliv Adult Signature Required
Adult Signature Restricted Del Branwen Ellis NJ Pinelands Commission P. O. Box 359 New Lisbon, NJ 08064

1174 2000 7022

PS Form 3800, April 2015 PSN 7530-02-000-9047



**Property Owner Certified Mail Receipts** 



96,	U.S. Postal Service™ CERTIFIED MAIL® RECEIPT  Domestic Mail Only	h01	U.S. Postal Service™ CERTIFIED MAIL® RECEIPT Domestic Mail Only
i-a l	For delivery information, visit our website at www.usps.com®  OFFCALUSE  Certified Mail Fee  \$  Extra Services & Fees (check box, add fee as appropriate)  Return Receipt (hardcopy)  Return Receipt (electronic)  Certified Mail Restricted Delivery  Adult Signature Required  Adult Signature Required  Adult Signature Restricted Delivery \$  Postage  ZACCARELLI, JOSEPH S & GAIL  695 OLD SCHOOL HOUSE DR  SPRINGFIELD, PA 19064	7022 0410 0002 1175 08	For delivery information, visit our website at www.usps.com*  OFF C S E  Certified Mall Fee  \$  Extra Services & Fees (check box, add fee as appropriate)  Return Receipt (hardcopy)  Return Receipt (electronic)  Certified Mall Restricted Delivery  Adult Signature Required  Adult Signature Restricted Delivery \$  Postage  WETZLER, SCOTT & HEATHER  3 HIGHLAND AVE  BEESLEY'S POINT, NJ 08223
7052 0410 0005 11	U.S. Postal Service TM CERTIFIED MAIL® RECEIPT Domestic Mail Only  For delivery information, visit our website at www.usps.com Certified Mail Fee  \$ Extra Services & Fees (check box, add fee as appropriate)   Return Receipt (hardcopy)   Return Receipt (hardcopy)   Return Receipt (electronic)   Certified Mail Restricted Delivery \$   Adult Signature Required \$   Adult Signature Restricted Delivery \$   Tot     MULLEN,PATRICK   See Reverse for Instruction:    See Reverse for Instruction:   RECEIPT   Domestic Mail Receipt   Postaria     Postmark     Here     Here     Here     Here     MULLEN,PATRICK     See Reverse for Instruction:   Certified Mail Section     Postmark     Here     Here     MULLEN,PATRICK     See Reverse for Instruction:   Certified Mail Receipt (hardcopy)     Postmark     Here     Here     MULLEN,PATRICK     See Reverse for Instruction:   Certified Mail Pec     Postmark     Here     Here     MULLEN,PATRICK     See Reverse for Instruction:   Certified Mail Pec     See Reverse for Instruction:	7022 O410 0002 1175 0781	PS Form 3800, April 2015 PSN 7530-02-000-9047  U.S. Postal Service  CERTIFIED MAIL® RECEIPT  Domestic Mail Only  For delivery information, visit our website at www.usps.com  Certified Mail Fee  \$  Extra Services & Fees (check box, add fee as appropriate)  Return Receipt (hardcopy)  Return Receipt (electronic)  Certified Mail Restricted Delivery  Adult Signature Required  Adult Signature Restricted Delivery \$  Hale, TOM & KAREN  4 SHERWOOD CT  HILLSBOROUGH, CA 94010
7022 O410 0002 1175 0750	U.S. Postal Service  CERTIFIED MAIL® RECEIPT  Domestic Mail Only  For delivery information, visit our website at www.usps.com®.  Certified Mail Fee  \$  Extra Services & Fees (check box, add fee as appropriate)  Return Receipt (hardcopy)  Return Receipt (electronic) \$  Adult Signature Required \$  Adult Signature Restricted Delivery \$  Postage  ATLANTIC CITY ELECTRIC CO R/E DEPT  5100 HARDING HWY #100  MAYS LANDING, NJ 08330  PS Form 3800, April 2015 PSN 7530-02-000-9047 See Reverse for Instructions	7022 O410 0002 1175 0767	U.S. Postal Service Mail RECEIPT  Domestic Mail Only  For delivery information, visit our website at www.usps.com  Certified Mail Fee  \$ Extra Services & Fees (check box, add fee as appropriate)   Return Receipt (hardcopy)   Return Receipt (electronic)   Certified Mail Restricted Delivery   Adult Signature Required   Adult Signature Required   Adult Signature Restricted Delivery   BEESLEY'S POINT, NJ 08224  PS Form 3800, April 2015 PSN 7539-02-000-9047  See Reverse for Instruction  See Reverse for Instruction  Termy  See Reverse for Instruction  See Reverse for Instruction  Termy  See Reverse for In





90	U.S. Postal Service™ CERTIFIED MAIL® RECEIPT  Domestic Mail Only	13	U.S. Postal Service <sup>™</sup> CERTIFIED MAIL <sup>®</sup> RECEIPT  Domestic Mail Only
20 25LL 5000 DLPO 5505	For delivery information, visit our website at www.usps.com®  Certified Mail Fee  \$  Extra Services & Fees (check box, add fee as appropriate)  Return Receipt (hardcopy)  Return Receipt (electronic)  Certified Mail Restricted Delivery  Adult Signature Required  Adult Signature Required  BRAGG, VALERIEJ  4 HIGHLAND AVE  MARMORA, NJ 08223  PS Form 3800, April 2015 PSN 7550-02-000-9047  See Reverse for Instructions	2022 0410 0002 1175 OB	For delivery information, visit our website at www.usps.com*.  OFFICALUSE  Certified Mail Fee  \$ Extra Services & Fees (check box, add fee as appropriate)    Return Receipt (hardcopy)   Postmark     Certified Mail Restricted Delivery   Postmark     Adult Signature Required   Adult Signature Restricted Delivery     Adult Signature Restricted Delivery   Postmark     See MURPHY, BENEDICT   S44 NORTH SHORE RD     BEESLEY'S POINT, NJ 08223
7022 0410 0002 1175 0583	U.S. Postal Service CERTIFIED MAIL® RECEIPT  Domestic Mail Only  For delivery information, visit our website at www.usps.com  FC L L SE  Certified Mail Fee  \$ Extra Services & Fees (check box, add fee as appropriate)  Return Receipt (hardcopy)  Return Receipt (electronic)  Certified Mail Restricted Delivery  Adult Signature Required  Adult Signature Restricted Delivery \$  Postage  ROLLER, KEITH CHARLES & BONNIE LYNN  Sent 6 HERITAGE DR  BEESLEY'S POINT, NJ 08223  City:  PS Form 3800, April 2015 PSN 7530-02-000-9047 See Reverse for Instructions	7022 0410 0002 1175 0590	U.S. Postal Service  CERTIFIED MAIL® RECEIPT  Domestic Mail Only  For delivery information, visit our website at www.usps.com  OFF CIALUSE  Certifled Mail Fee  \$  Extra Services & Fees (check box, add fee as appropriate)  Return Receipt (hardcopy)  Return Receipt (electronic)  Adult Signature Required  Adult Signature Restricted Delivery \$  Adult Signature Restricted Delivery \$  SOUTHARD, DAVID E & RENEE I  SOT NORTH SHORE RD  MARMORA, NJ 08223  Si  Ci  PS Form 3800, April 2015 PSN 7530-02-000-9047 See Reverse for Instructionic
7022 0410 0002 1175 0569	U.S. Postal Service  CERTIFIED MAIL® RECEIPT  Domestic Mail Only  For delivery information, visit our website at www.usps.com  OFFC AUSE  Certified Mail Fee  Extra Services & Fees (check box, add fee as appropriate)  Return Receipt (lectronic)  Return Receipt (electronic)  Adult Signature Required  Adult Signature Restricted Delivery \$  Adult Signature Restricted Delivery \$  DAVIS, MARC R & ELIZABETH G  807 LINCOLN AVE  MARMORA, NY 13057  CEPTION 3800, April 2015 PSN 7530-02-000-9047  See Reverse for Instructions	7250 SCTT 2000 OTh0 220C	U.S. Postal Service  CERTIFIED MAIL® RECEIPT  Domestic Mail Only  For delivery information, visit our website at www.usps.com*  OFFICAUSE  Certified Mail Fee  \$  Extra Services & Fees (check box, add fee as appropriate)  Return Receipt (hardcopy)  Return Receipt (electronic)  Adult Signature Required  Adult Signature Required  Adult Signature Restricted Delivery \$  Postage  ROMANINI, LOU & KERI  3 HERITAGE DR  BEESLEY'S POINT, NJ 08223  Cit.  PS Form 3800, April 2015 PSN 7530-02-000-9047  See Reverse for Instructions











U.S. Postal Service™ U.S. Postal Service™ **CERTIFIED MAIL® RECEIPT CERTIFIED MAIL® RECEIPT** 0255 Domestic Mail Only Domestic Mail Only 40 For delivery information, visit our website at www.usps.com® For delivery information, visit our website at www.usps.com® ιc Ŋ Certified Mail Fee 117 PM \$ Extra Services & Fees (check box, add fee as appropriate) xtra Services & Fees (check box, add fee as appropriate) Return Receipt (hardcopy) Return Receipt (hardcopy) Return Receipt (electronic) Postmark ПП Return Receipt (electronic) Postmark Here 177 00 Certified Mail Restricted Delivery Certified Mail Restricted Delivery Here Adult Signature Required Adult Signature Required Adult Signature Restricted Delivery \$ MANAGEM NO THESE Adult Signature Restricted Delivery \$ \_\_\_\_\_ 0470 0470 6 Postage 912 NORTH SHORE ROAD, LLC Tot MITCHELL, JOHN S & CHARLOTTE LANGE 107430 913 NORTH SHORE ROAD, LLC 7022 \$ Sei 2 BEESLEYS PL nu **547 SUNNY AVE** WY 7026 MARMORA, NJ 08223 Str SOMERS POINT, NJ 08244 Cit; PS Form 3800, April 2015 PSN 7530-02-000-9047 See Reverse for Instructions PS Form 3800, April 2015 PSN 7530-02-000-9047 See Reverse for Instructions























**Entities Required to be Notified for Installation of Submarine Cables Certified Mailing Receipts** 



	U.S. Postal Service <sup>™</sup>
	CERTIFIED MAIL® RECEIPT
<b>±</b>	Domestic Mail Only
0064	For delivery information, visit our website at www.usps.com
	OFFICIAL USE
1175	Certifled Mail Fee
년	\$ 60
	Extra Services & Fees (check box, add fee as appropriate)  Return Receipt (hardcopy)
밉	Return Receipt (electronic) \$ Postmark  Certified Mail Restricted Delivery \$
000	Adult Signature Required \$
	Adult Signature Restricted Delivery \$
0470	
1	David Wallace North Atlantic Clam Association
	1142 Hudson Road
7022	Cambridge, MD 21613
2	Compilego, me 21010

PS Form 3800, April 2015 PSN 7530-02-000-9047




	U.S. Postal Service
	CERTIFIED MAIL® RECEIPT
13	Domestic Mail Only
	For delivery information, visit our website at www.usps.com*.
1175	Certified Mail Fee
2000	Extra Services & Fees (check box, add fee as appropriate)    Return Receipt (leardcopy) \$
Q	Postage
0470	Carol Broccoli
	Rutgers Cooperative Extension
ĽП	102 Ryders Lane
702	Law's House
$\overline{\sim}$	New Brunswick, NJ 08901
	DS Form 2000 April 2015 DON 7500 00 000 0007
	PS Form 3800, April 2015 PSN 7530-02-000-9047 See Reverse for Instructions
	PS Form 3800, April 2015 PSN 7530-02-000-9047 See Reverse for Instructions
E	U.S. Postal Service <sup>™</sup> CERTIFIED MAIL® RECEIPT Domestic Mail Only
033	U.S. Postal Service <sup>™</sup> CERTIFIED MAIL <sup>®</sup> RECEIPT  Domestic Mail Only
	U.S. Postal Service <sup>™</sup> CERTIFIED MAIL <sup>®</sup> RECEIPT Domestic Mail Only  For delivery information, visit our website at www.usps.com <sup>®</sup> OFFICIALUSE
	U.S. Postal Service™  CERTIFIED MAIL® RECEIPT  Domestic Mail Only  For delivery information, visit our website at www.usps.com®.  Certified Mail Fee
1175 00	U.S. Postal Service™ CERTIFIED MAIL® RECEIPT Domestic Mail Only  For delivery information, visit our website at www.usps.com®  OFFICIAL USE  Certified Mail Fee \$ Extra Services & Fees (check box, add fee as appropriate)
1175 00	U.S. Postal Service™ CERTIFIED MAIL® RECEIPT Domestic Mail Only  For delivery information, visit our website at www.usps.com®.  OFFICIAL USE  Certified Mail Fee \$  Extra Services & Fees (check box, add fee as appropriate)  □ Return Receipt (fundcopy)    Peturn Receipt (fundcopy)   Peturn Receipt (fundcopy)
1175 00	U.S. Postal Service ™ CERTIFIED MAIL® RECEIPT  Domestic Mail Only  For delivery information, visit our website at www.usps.com  Certified Mail Fee  \$ Extra Services & Fees (check box, add fee as appropriate)    Return Receipt (inardcopy) \$   Return Receipt (inardcopy) \$   Certified Mail Restricted Delivery \$   Certified Mail Restricted Delivery \$
	U.S. Postal Service™ CERTIFIED MAIL® RECEIPT Domestic Mail Only  For delivery information, visit our website at www.usps.com  Certified Mail Fee  \$ Extra Services & Fees (check box, add fee as appropriate)    Return Receipt (electronic)
00 27.L. 5000	U.S. Postal Service ™ CERTIFIED MAIL® RECEIPT  Domestic Mail Only  For delivery information, visit our website at www.usps.com  Certified Mail Fee  \$ Extra Services & Fees (check box, add fee as appropriate)    Return Receipt (inardcopy) \$   Return Receipt (inardcopy) \$   Certified Mail Restricted Delivery \$   Certified Mail Restricted Delivery \$
1175 00	U.S. Postal Service CERTIFIED MAIL® RECEIPT  Domestic Mail Only  For delivery information, visit our website at www.usps.com  Certified Mail Fee  Extra Services & Fees (check box, add fee as appropriate)  Return Receipt (nardcopy)  Return Receipt (electronle)  Certified Mail Restricted Delivery \$  Adult Signature Required  Actult Signature Restricted Delivery \$

7022

P. O. Box 420

Mail Code 501-03 Trenton, NJ 08625

PS Form 3800, April 2015 PSN 7530-02-000-9047





**Newspaper Notices** 

#### **Display Advertisement**

Take notice that an application will be submitted to the New Jersey Department of Environmental Protection (NJDEP), Land Resources Protection Program for a Flood Hazard Area (FHA) Individual Permit (IP), Freshwater Wetlands (FWW) IP, Waterfront Development In-Water and Upland (WFD) and Coastal Area Facilities Resource Area (CAFRA) IP, Coastal Wetlands IP, and Tidelands Utility and Dredging License Application:

**APPLICANT** 

NAME, ADDRESS: Ocean Wind, LLC

399 Boylston St. 12th Floor, Boston, MA 02116

**PROJECT NAME:** Ocean Wind 1 Offshore Wind Farm Project

PROJECT

**DESCRIPTION:** Ocean Wind LLC (Ocean Wind), a joint venture between Ørsted Wind Power North America LLC

(Ørsted) and Public Service Enterprise Group Renewable Generation LLC (PSEG)), is developing the Ocean Wind 1 Offshore Wind Farm (OCW01) Project (OCW01 or Project) pursuant to the Bureau of Ocean Energy Management (BOEM) requirements for the commercial lease of submerged lands for renewable energy development on the outer continental shelf (Lease Area OCS-A0498). Ocean Wind intends to develop, build, operate, and own (through one or more affiliated special purpose entities) a 1,100 megawatt (MW) wind farm located approximately 15 miles off the coast of New Jersey within the OCS-A 0498 Lease area (the "Project"). As a part of Project development, Ocean Wind is looking to best utilize the available points of interconnection to the onshore grid. The onshore export cables, substations, and grid connection are intended to be located in Ocean and Cape May County, New Jersey. As part of the studies to support the feasibility of this onshore interconnection, Ocean Wind is submitting this application for a FHA IP, FWW IP, WFD/CAFRA IP, Coastal Wetlands IP and

Tidelands Utility and Dredging License Application for the Project.

PROJECT STREET ADDRESS, BLOCK/LOT:

Lacey Township, New Jersey Block 1001 / Lots 4.06, 4.05, 4.02

Block 100 / Lots 1.05, 1.06, 1.07, 20.02

Block 1000/ Lot 1 Block 101/ Lot 1.02

Township of Ocean, New Jersey 08758

Block 41 / Lot 43

Berkeley Township, New Jersey 08721

Block 1750/ Lot 1

MUNICIPALITES: Ocean Township, Lacey Township, Berkely Township

COUNTY: Ocean County

The complete permit application package can be reviewed at either the municipal clerk's office or by appointment at the NJDEP's Trenton office. The NJDEP welcomes comments and any information that you may provide concerning the proposed development and site. Please submit your written comments within 15 calendar days of receiving this notice to:

New Jersey Department of Environmental Protection Division of Land Use Regulation Mail code 501-02A, P.O. Box 420 Trenton, NJ 08625

Attn: Township of Ocean, Lacey Township, Berkely Township Supervisors

Phone: (609) 777-0454

#### **Display Advertisement**

Take notice that an application will be submitted to the New Jersey Department of Environmental Protection (NJDEP), Land Resources Protection Program for a Flood Hazard Area (FHA) Individual Permit (IP), Freshwater Wetlands (FWW) IP, Waterfront Development In-Water and Upland (WFD) and Coastal Area Facilities Resource Area (CAFRA) IP, Coastal Wetlands IP, and Tidelands Utility and Dredging License Application:

**APPLICANT** 

NAME, ADDRESS: Ocean Wind, LLC

399 Boylston St. 12th Floor, Boston, MA 02116

PROJECT NAME: Ocean Wind 1 Offshore Wind Farm Project

**PROJECT** 

DESCRIPTION: Ocean Wind LLC (Ocean Wind), a joint venture between Ørsted Wind Power North America LLC

(Ørsted) and Public Service Enterprise Group Renewable Generation LLC (PSEG)), is developing the Ocean Wind 1 Offshore Wind Farm (OCW01) Project (OCW01 or Project) pursuant to the Bureau of Ocean Energy Management (BOEM) requirements for the commercial lease of submerged lands for renewable energy development on the outer continental shelf (Lease Area OCS-A0498). Ocean Wind intends to develop, build, operate, and own (through one or more affiliated special purpose entities) a 1,100 megawatt (MW) wind farm located approximately 15 miles off the coast of New Jersey within the OCS-A 0498 Lease area (the "Project"). As a part of Project development, Ocean Wind is looking to best utilize the available points of interconnection to the onshore grid. The onshore export cables, substations, and grid connection are intended to be located in Ocean and Cape May County, New Jersey. As part of the studies to support the feasibility of this onshore interconnection, Ocean Wind is submitting this application for a FHA IP, FWW IP, WFD/CAFRA IP, Coastal Wetlands IP and

Tidelands Utility and Dredging License Application for the Project.

**PROJECT STREET** ADDRESS. BLOCK/LOT:

> Ocean City, New Jersey 08226 Block 611.11/ Lot 137. 145

Block 3500/ Lot 1

Block 71/Lot 1

Upper Township, New Jersey 08223

Block 479 / Lot 76

Roosevelt Blvd and Route 9 right-of-way, Upper Township

Cape May County Right of Ways, New Jersey

**MUNICIPALITES:** Ocean City, Upper Township

COUNTY: Cape May

The complete permit application package can be reviewed at either the municipal clerk's office or by appointment at the NJDEP's Trenton office. The NJDEP welcomes comments and any information that you may provide concerning the proposed development and site. Please submit your written comments within 15 calendar days of receiving this notice to:

New Jersey Department of Environmental Protection Division of Land Use Regulation Mail code 501-02A, P.O. Box 420 Trenton, NJ 08625 Attn: Ocean City and Upper Township Supervisors

Phone: (609) 777-0454



# Cape May County Herald/Herald Times Seawave Corporation 1508 Route 47 Rio Grande, NJ 08242 (609) 886-8600 legals@cmcherald.com

STATE OF NEW JERSEY COUNTY OF CAPE MAY AFFIDAVIT OF PUBLICATION

**Janet Seitz,** being duly sworn, deposes on her oath that she is clerk of the Seawave Corporation published at Rio Grande, New Jersey and that the notice pertaining to NJDEP/CAFRA NOTICE of which a copy is enclosed, was published in the Cape May County Herald/Herald Times Newspapers July 27, 2022

Subscribed to and sworn before me on July 27, 2022

Brian J. Clarke

Notary Public, State of New Jersey

Brun J. Clake

Commission # 50174821

Exp. 10/31/2026

Yanet Seitz

and may be inspected, during normal business hours, in the Middle Township Zoning Office, Middle Township Municipal Building, Boyd and Mechanic Streets, Cape May Court House, New Jersey, by all interested parties. Further, any interested party may appear in person or by attorney of the table of the Action of the Middle Street. It said hearing and participate therein in accordance with the rules of the Middle cownship Zoning Board. This notice is sent/ cipal Land Use Law. nt to the requirements

to the City of Cape May Planning Board for approval for variance relief which will permit me to subdivide an existing lot into two lots.

applicant is proposing to

You are hereby notified that I have applied

TAKE NOTICE\* that a hearing will be held

Phone: (609) 463-4601 1x Fee= \$30.40 John and Mary Miller, Applicants Andrew D. Catanese, Esquire Cape May Court House, NJ 08210 Attorney for Applican berry Drive, Suite 2A atanese Hillegass, P.C.

The property is located at 458 West Perry Street, and designated as Block 1031

single-tamily home

into two lots for construction of two

음

ADJUSTMENT
NOTICE OF HEARING ON APPLICATION
FOR DEVELOPMENT MIDDLE TOWNSHIP ZONING BOARD OF

Street, and designated as Block 1031, Lot 1 on the tax map of City of Cape May. New Jersey. This property is located in the R-2 Zoning District. Relief is being sought from the following section(s) of the City's ordinance: Section 525-15(B)(1) Table 1, Lot Size, Lot Width, Lot Frontlage and Building Setback on Park Boulevard, along with any and all other applicable sections needed for approval of said matter and any and all other variances, approvals or waivers deemed necessary and appropriate

contrary to §250-401. Said property was formerly a Residential Business (RB) zone prior to the Master Plan in 2010. Applicant also seeks a Hardship Variance for the property for minimum lot area, and to install

Address of Property Subject to Application: 921 Stone Harbor Boulevard c/o Monzo Catanese Hillegass, P.C. 211 Bayberry Drive, Suite 2A, Cape May Court House, NJ 08210 Applicant/Owner Name: KRB Properties, LLC Cape May Court House, NJ 08210

The City of Cape May Planning Board on-August 9, 2022 will hold a public hearing on my application City Hall, 6:30 p.m., located at 643 Washington Street, Cape May New

631.E, as well as, any other variances or relief the Board may require. Contrary to the requirements of Section(s) 250-401; 250-401.B, 250-631.A, and 250-631.E of

by the Board at the time of the hearing.

required convers to the providing height of 24' with a an accessory building height of 24' with a an accessory building height of 24' with a

septic on .92 acres where 1 acre is quired contrary to the provision of §250-

footprint of 638 SF greater than the printcipal structure contrary to §250-631.A and §250-

Block: 313 Lat(s): 120 & 120.01

time, at the Middle Township Municipal Building, located at Boyd and Mechanic Streets, Cape May Court House, New Jersey 08210, the Middle Township Zoning Board of Adjustment will hold a hearing on the application for development of the implementand. Associated Section 1 relief is sought relating to the marina for minimum tot width, minimum tot trontage, driveway buffer, access to roadway, buffer to residential use and landscape buffer. Variance relief PLEASE TAKE NOTICE that on the 11th day of August, 2022 at 6:00 p.m., prevailing he proposed duplexes for use, imperious coverage, maximum stories, minimum roof pitch and minimum distance to pool. The s sought relating to the construction construction of two residential duplexes and etain the existing the marina. Variance ipplicant may request additional variances and other relief as may be identified by the division and minor site plan approva divide the existing premises into three undersigned. Applicant seeks minor and its profes use variance relief to permit Jersey. All documents pertaining to this application are on file with the Planning/ application are on file with the Planning/ Zoning Board Secretary and are available for public review during regular working hours (M-F 8:30am – 4:30pm). Any interested party may appear at said hearing and processing the performance of the performance Attorney for the Applicant Jersey Development Grou 1x Fee= \$20.56

7/27/22

Ronald J. Gelzunas, Esquire

ment Group, LLC

the rules of the City of Cape May Planning

person or by attorney at said hearing and participate therein in accordance with the Further, any interested party may appear in hearing date, during normal business hours.

rules of Middle Township Zoning Board

Notice is given pursuant to NJSA

and participate

MIDDLE TOWNSHIP ZONING BOARD NOTICE OF APPLICATION F

Ŗ

CHARLES W. SANDMAN, III,

\*Must be served and published accordance with NJSA 40:55D-12, et seq

DEVELOPMENT or APPEAL

with the Secretary of the Middle Township Zoning Board/Zoning Officer at least ten (10) days prior to the said hearing and may be inspected, during normal business hours, in the Middle Township Municipal A copy of the said application and accompanying documents will be on file before the Middle Township Zoning Board of Adjustment at the Middle Township Municipal Building meeting room, Boyd and Mechanic Streets, Cape May Court House, NJ 08210, on the 11th day of August 2022, at 700 PM Eastern Time (US and Canada), the Court of the Court o

(or an appeal), regarding the above mentioned property, wherein the Applicant to consider an application for developm (or an appeal), regarding the abo

CAPE MAY CITY
PLANNING BOARD PUBLIC NOTICE SUBJECT PROPERTY STREET
ADDRESS: 68 Route 47 S
BLOCKLOT NUMBERS: Block 163.01 Lot
272

лурысапт 1x Fee=\$27.27 7/27/22

A full legal description of the premises can be found in the office of the sheriff of Cape May County. This sale is subject to unpaid taxes and assessments, tax, water and sewer liens and other Municipal

regarding the surplus, if any.

Assessments. The amount due can be obtained from the local taxing authority.

Amount due under judgment is \$322,146.52 with costs, interest and Sheriff's fees to be added. At the time of the sale cash, certified check or cashier's check in the amount of check or cashier's check in the amount of

into the superior court trust r-und and any person claiming the surplus, or any part thereof, may file a motion pursuant to Court Rules 4:64-3 and 4:57-2 stating the nature and extent of that person's claim and asking for an order directing payment of the surplus money. The Sheriff or other person conducting the sale will have information

2022 Qtr 2 Due: 05/01/2022 \$750.81 OPEN PLUS PENALTY OVER THE LIEN BEING FORECLOSED AND, IF SO CURRENT AMOUNT DUE THEREON

(Page A56 please)

# <u>Display Advertisement</u>

20% of the bid price is required.

mentioned property, wherein the Applicant (or Appellant) is seeking permission to: Applicant seeks approval for Minor Site Plan and Use Variance to construct a residential single family home and garage on a vacant tot in a Business (B) zone before the Zoning Board of Adjustment at the Middle Township Municipal Building meeting room, Boyd and Mechanic Streets, Cape May Court House, NJ 08210, on the 11th day of August, 2022, at 7:00 PM, to (or an appeal), regarding the above Take notice that an application will be submitted to the New Jersey Department of Environmental Protection (NJDEP), Land Resources Protection Program for a Flood Hazard Area (FHA) Individual Permit (IP), Freshwater Wetlands (FWW) IP, Water Development In-Water and Upland (WFD) and Coastal Area Facilities Resource Area (CAFRA) IP, Coastal Wetlands IP, and Tidelands Utility and Dredging License Application: Waterfront

APPLICANT NAME, ADDRESS:

Ocean Wind, LLC 399 Boylston St. 12th Floor, Boston, MA 02116

PROJECT DESCRIPTION: PROJECT NAME: Ocean Energy Management (BOEM) requirements for the commercial lease of submerged lands for renewable energy development on the outer continental shelf (Lease Area OCS-A0498). Ocean Wind intends to develop, build, operate, and own (through one or more affiliated special purpose entities) a 1,100 megawatt (MW) wind farm located approximately 15 miles off the coast of New Jersey within the OCS-A 0498 Lease area (the "Project"). As a part of Project development, Ocean Wind is looking to best utilize the available points of interconnection to the onshore grid. The onshore export cables, substations, and grid connection are intended to be located in Ocean and Cape May County, New Jersey. As part of the studies to support the feasibility of this onshore interconnection, Ocean Winc submitting this application for a FHA IP, FWW IP, WFD/CAFRA IP, Coastal Wetlands IP and Ocean Wind 1 Offshore Wind Farm Project Tidelands Utility and Dredging License Application for the Project. (Ørsted) and Public Service Enterprise Group Renewable Generation LLC (PSEG)), is developing the Ocean Wind 1 Offshore Wind Farm (OCW01) Project (OCW01 or Project) pursuant to the Bureau of Ocean Wind LLC (Ocean Wind), a joint venture between Ørsted Wind Power North America LLC

PROJECT STREET ADDRESS, BLOCK/LOT:

Maps and documents relating to the said matter, if any, will be available for public inspection in the office of the Zoning Board of Adjustment, at the Middle Township Municipal Building, 10 days prior to the

Ocean City, New Jersey 08226 Block 611.11/ Lot 137, 145 Block 3500/ Lot 1 Block 71/ Lot 1

Upper Township, New Jersey 08223 Block 479 / Lot 76

Roosevelt Blvd and Route 9 right-of-way, Upper Township

U

Cape May County Right of Ways, New Jersey

MUNICIPALITES: Ocean City, Upper Township

Cape May

SUBJECT PROPERTY- STREET ADDRESS: 3110 and 3112 Route 9 South BLOCKLOT NUMBERS:

Block 1436.01 Lot 14 & 15

Sentinel Self Storage 1065 Rt. 47 S

Grande, NJ 08242

TAKE NOTICE\* that a hearing will be held

56 Easy Street

Cape May Court House, NJ 08210 OWNER'S NAME: Mitchell Nichols

Public Notice of Auction
Pursuant to NJ: Self
(N.J.s.a.2A:44-187et seq.)
Public Notice of Lien

Self Storage ₽

COUNTY:

APPLICANTS/APPELLANT'S NAME AND ADDRESS: Mitchell Nichols Enterprises

7/27/22

1x Fee= \$29.06 ATTORNEY FOR APPLICANT

Trenton office. The NJDEP welcomes comments and any information that you may provide concerning the proposed development and site. Please submit your written comments within 15 calendar days of receiving this notice to: The complete permit application package can be reviewed at either the municipal clerk's office or by appointment at the NJDEP's

New Jersey Department of Environmental Protection Division of Land Use Regulation

Mail code 501-02A, P.O. Box 420

Frenton, NJ 08625

Public Auction Sale to the highest bidder Cash only, Contents of units as is \$100.00 Cash Deposit.

Thursday August 18, 2022 @ 11:00 am

Attn: Ocean City and Upper Township Supervisors Phone: (609) 777-0454

Unit # 1038- Daniel Tomes: Contents of unit: 7 bags, Bicycle, 6 boxes, dryer, hamper,

1x Fee= \$127.71

7/27/22



#### Classified Ad Receipt (For Info Only - NOT A BILL)

**HDR** Customer: 0005348729 Ad No.:

Run Times: 1 No. of Affidavits:

Run Dates: 07/26/22

#### Text of Ad:

Take notice that an application will be submitted to the New Jersey Department of Environmental Protection (NJDEP), Land Resources Protection Program for a Flood Hazard Area (FHA) Individual Permit (IP), Freshwater Wetlands (FWW) IP, Waterfront Development In-Water and Upland (WFD) and Coastal Area Facilities Resource Area (CAFRA) IP, Coastal Wetlands IP, and Tidelands Utility and Dredging License Application:

APPLICANT
NAME, ADDRESS: Ocean Wind, LLC
399 Boylston St. 12th Floor, Boston, MA 02116 PROJECT NAME: Ocean Wind 1 Offshore Wind Farm Project

PROJECT DESCRIPTION: Ocean Wind LLC (Ocean Wind), a joint venture between Ørsted Wind Power North America LLC (Ørsted) and Public Service Enterprise Group Renewable Generation LLC (PSEG)), is developing the Ocean Wind 1 Offshore Wind Farm (OCW01) Project (OCW01 or Project) pursuant to the Bureau of Ocean Energy Management (BOEM) requirements for the commercial lease of submerged lands for renewable energy development on the outer continental shelf (Lease Area OCS-A0498). Ocean Wind intends to develop, build, operate, and own (through one or more affiliated special purpose entities) a 1,100 megawatt (MW) wind farm located approximately 15 miles off the coast of New Jersey within the OCS-A 0498 Lease area (the "Project"). As a part of Project development, Ocean Wind is looking to best utilize the available points of interconnection to the onshore grid. The onshore export cables, substations, and grid connection are intended to be located in Ocean and Cape May County, New Jersey. As part of the studies to support the feasibility of this onshore interconnection, Ocean Wind is submitting this application for a FHA IP, FWW IP, WFD/CAFRA IP, Coastal Wetlands IP and Tidelands Utility and Dredging License Application for the Project.

#### PROJECT STREET ADDRESS.

PROJECT STREET ADDRESS,
BLOCK/LOT: Lacey Township, New Jersey
Block 1001 / Lots 4.06, 4.05, 4.02
Block 1000 / Lots 1.05, 1.06, 1.07, 20.02
Block 1000 / Lot 1
Block 101 / Lot 1.02
Township of Ocean, New Jersey 08758
Block 41 / Lot 43
Berkeley Township, New Jersey 08721
Block 1750 / Lot 1

MUNICIPALITES: Ocean Township, Lacey Township, Berkely Township

COUNTY: Ocean County
The complete permit application package can be reviewed at either the municipal clerk's office or by appointment at the NJDEP's Trenton office. The NJDEP welcomes comments and any information that you may provide concerning the proposed development and site. Please submit your written comments within 15 calendar days of receiving this notice to:

New Jersey Department of Environmental Protection Division of Land Use Regulation Mail code 501-02A, P.O. Box 420 Trenton, NJ 08625 Attn: Township of Ocean, Lacey Township, Berkely Township Supervisors Phone: (609) 777-0454 (\$68.64)

-0005348729-01



**Certified List of Property Owners Within 200 Feet** 

PAGE 1

ADJACENT PROPERTY LISTING APPLICANT: 1506\_1750\_1

TAXING DISTRICT 06 BERKELEY TWP COUNTY 15 OCEAN PROPERTY ID PROPERTY LOCATION CLASS OWNERS NAME & ADDRESS 1718 101 TWENTY-FOURTH AVE KUMMLER, HERMAN A & OWENS, DEBRA A 2 2430 ~ 133 HEMPSTEAD RD TRENTON NJ 08610 CIRMINELLO, GEORGIA 1718 105 TWENTY-FOURTH AVE 2 2432 / 105 24TH AVE SO SEASIDE PARK NJ 08752 1718 109 TWENTY-FOURTH AVE BASKIN, DANIEL & JOYCE 2 2434 / 72 S WYETTA RD MEDFORD NJ 08055 1718 115 TWENTY-FOURTH AVE 2 MANGANELLI, ROBERT A SR & B J 115 TWENTY-FOURTH AVE 2436 < SEASIDE PARK NJ 08752 1718 119 TWENTY-FOURTH AVE 2 DEINER, JOAN M 2438 13 VOORHEES RD NEW BRUNSWICK NJ 08901 1718 123 TWENTY-FOURTH AVE TAMASY, GEORGE G & GAIL E 2 2440 < 123 TWENTY-FOURTH AVE SO SEASIDE PARK NJ 08752 1718 127 TWENTY-FOURTH AVE PREVITE, ROBERT 2 127 TWENTY-FOURTH AVE 2442 6 SO SEASIDE PARK NJ 08752 1718 131 TWENTY-FOURTH AVE ALBARELLA, KEITH E & KIMBERLY A 2 2444 / 384 BOYNTON AVE CLARK NJ 07066 1718 135 TWENTY-FOURTH AVE DE STEFANO, GREGORY & MOLLY 2 2446 135 TWENTY-FOURTH AVE SEASIDE PARK NJ 08752 1719 267 TWENTY-FOURTH AVE STATE OF NEW JERSEY (DEP) 15C 242 ( 242.01,2478 401 E STATE ST TRENTON NJ 08625 1719 201 TWENTY-FOURTH AVE GEARY, DENISE F & ROBERT 201 TWENTY-FOURTH AVE 2450 / SO SEASIDE PARK NJ 08752 1719 205 TWENTY-FOURTH AVE 2 GASPER, TERRY M & LOUISE 2452 / 249 HIGHLAND DR MILLTOWN NJ 08850 1719 211 TWENTY-FOURTH AVE PADAVANO, SALVATORE & LINDA 2 2454 / 211 TWENTY-FOURTH AVE SO SEASIDE PARK NJ 08752 1719 213 TWENTY-FOURTH AVE PIERPONT, CHRISTOPHER & MAUREEN 2 250 SHADYSIDE RD 2456 / RAMSEY NJ 07446

PAGE 1

ADJACENT PROPERTY LISTING APPLICANT: 1506\_1750\_1

TAXING DISTRICT 06 BERKELEY TWP COUNTY 15 OCEAN PROPERTY ID PROPERTY LOCATION CLASS OWNERS NAME & ADDRESS 1716 206 TWENTY-FOURTH AVE 2 ENDRESON, TROY 2453 -82 KEATS AVE TOMS RIVER NJ 08753 1716 210 TWENTY-FOURTH AVE ENDRESON, TROY 1 2455 < 82 KEATS AVE TOMS RIVER NJ 08753 1716 214 TWENTY-FOURTH AVE 2 BAXTER, DENNIS G 2457 -214 TWENTY-FOURTH AVE SEASIDE PARK NJ 08752 1716 TWENTY-FOURTH AVE 1 POPE, JEFFREY L & NANCY D 2459 ~ 4567 ATWOOD RD STONE RIDGE NY 12484 1716 224 TWENTY-FOURTH AVE 2 DEGNAN, BEATRICE C/O KEN DEGNAN 2461 ′ 419 WASHINGTON AVE SPRING LAKE NJ 07762 1716 226 TWENTY-FOURTH AVE 2 NORELLI, CHRIS & HUMKE, CHRISTIANA 2463 ′ 225 NEW YORK AVE JERSEY CITY NJ 07307 1716 230 TWENTY-FOURTH AVE MKL LLC 2 2465 346 HIGHLAND ST CRESSKILL NJ 07626 1716 -234 TWENTY-FOURTH AVE 2 D'ANDREA, RAYMOND T 2467 234 TWENTY-FOURTH AVE SO SEASIDE PARK NJ 08752 1716 238 TWENTY-FOURTH AVE 2 WHITEMAN, DONALD B JR & GAIL 2469 238 24TH AVE SO SEASIDE PARK NJ 08752 1716 242 TWENTY-FOURTH AVE WAGNER, RICHARD A & ANGELA M 2 2471 242 TWENTY-FOURTH AVE SO SEASIDE PARK NJ 08752 244 TWENTY-FOURTH AVE 1716 2 REYMANN, CHRISTOPHER & KIMBERLY 2473.01 244 TWENTY-FOURTH AVE SO SEASIDE PARK NJ 08752 1716 248 TWENTY-FOURTH AVE 2 MANNARINO, JENNIFER & SCHNAUFER, C M 2475.01 248 TWENTY-FOURTH AVE SO SEASIDE PARK NJ 08752 1716 2477 250 TWENTY-FOURTH AVE 2 LANDIS, EDWARD & JUDITH 68 CYPRESS MARSH DR HILTON HEAD SC 29926

6-30-21

PAGE 1

ADJACENT PROPERTY LISTING

APPLICANT: 1506\_1750\_1

DIRIENZO, JOSEPH & JUSTINE

07023

207 BELVEDERE AVE

FANWOOD NJ

TAXING DISTRICT 06 BERKELEY TWP COUNTY 15 OCEAN PROPERTY ID PROPERTY LOCATION CLASS OWNERS NAME & ADDRESS 1717 CENTRAL AVE 15C NEW JERSEY STATE DEP 242 -401 E STATE ST TRENTON NJ 08625 1717 13 TWENTY-FOURTH AVE 2 MATERA, DONATO 2410 \_ 399 WALNUT ST YONKERS NY 10700 1717 9 TWENTY-FOURTH AVE 2 MANCINI, DOMINICK E & ANGELA G 2412 ~ 9 TWENTY-FOURTH AVE SO SEASIDE PARK NJ 08752 1717 12 TWENTY-FOURTH AVE FOULON, GILBERT M III & JEANNE 2414 ~ 13 HEWLETT RD TOWACO NJ 07082 1717 17 TWENTY-FOURTH AVE 2 CORAZZA, THOMAS & JOANNE 17 TWENTY-FOURTH AVE 2416 🔪 SO SEASIDE PARK NJ 08752 1717 21 TWENTY-FOURTH AVE 2 FOULON, G MICHAEL & JEANNE 2418 13 HEWLETT RD TOWACO NJ 07082 1717 COMPTON, KAREN L 25 TWENTY-FOURTH AVE 2 2420 -25 TWENTY-FOURTH AVE SO SEASIDE PARK NJ 08752 1717 37 TWENTY-FOURTH AVE CORAZZA, ROBERT 25-40 SHORE BLVD #20-S 2422 ASTORIA NY 11102 1717 41 TWENTY-FOURTH AVE ACKERMAN, GEORGE H 2424 \ 344 JEFFERSON ST RIDGEWOOD NJ 07450 1717,241 KINGS GATE CONDO C1 2 GELBERG, SETH 301 \_ В1720 L5 20 APPLE GROVE DR HOLMDEL NJ 07733 1717.241 KINGS GATE CONDO C2 THIEL, RICHARD C JR B1720 L5 302 \_ 1 TWENTY-FOURTH AVE-C3 SO SEASIDE PARK 08752 1717,241 KINGS GATE CONDO C3 THIEL, RICHARD C JR 303 В 1720 L5 1 TWENTY-FOUTH AVE-C3 SO SEASIDE PARK NJ 08752 1717.241 KINGS GATE CONDO C4 2 THIEL, RICHARD C JR 304 ( B1720 L5 1 TWENTY-FOURTH AVE-C3 SO SEASIDE PARK NJ 08752

2

1717.241

305 ,

KINGS GATE CONDO C5

B1720 L5

6.30.31

08625.0420

PAGE 2

ADJACENT PROPERTY LISTING APPLICANT: 1506\_1750\_1 COUNTY 15 OCEAN TAXING DISTRICT 06 BERKELEY TWP PROPERTY ID PROPERTY LOCATION CLASS OWNERS NAME & ADDRESS 1717.241 KINGS GATE CONDO C6 CASERO, WILLIAM J PO BOX 4064 2 306 -B1720 L5 ROSELLE PARK NJ 07204 1718 💄 2401 CENTRAL AVE 15C STATE OF NEW JERSEY C/O LISA PARYSZ 241 PO BOX 420 (DEP) 243

TRENTON NJ

08752

ADJACENT PROPERTY LISTING

APPLICANT: 1506\_1750\_1 COUNTY 15 OCEAN

TAXING DISTRICT 06 BERKELEY TWP PROPERTY ID PROPERTY LOCATION CLASS OWNERS NAME & ADDRESS 1714 / 103 CENTRAL AVE ISLAND BEACH ASSOC INC C/O A LEONE 4A 235 ISLAND BEACH MOTOR 2308 OCEAN AVE SO SEASIDE PARK NJ 08752 1715 110 TWENTY-FOURTH AVE 2 COLOMBO, MICHAEL L 2435 110 TWENTY-FOURTH AVE SO SEASIDE PARK NJ 08752 1715 114 TWENTY-FOURTH AVE 2 HERDMAN, JAMES F & MARIE E ETAL 2437 / 114 24TH AVE SEASIDE PARK NJ 08752 116 TWENTY-FOURTH AVE 1715 SHALAYDA, EUGENE 2439 / 116 TWENTY-FOURTH AVE SO SEASIDE PARK NJ 08752 1715 120 TWENTY-FOURTH AVE 1 CRUZ, DIEGO & LAURA 2441 \_ 40 NEW YORK AVE HAWTHORNE NJ 07506 1715 126 TWENTY-FOURTH AVE 2 HOLLENBACK, FRANCES M 2443 -1030 NEWTON ST NORTH BRUNSWICK NJ 08902 1715 130 TWENTY-FOURTH AVE 2 CLEVERLY, MARK & PATRICIA 2445 ~ PO BOX 8511 LANDING NJ 07850 1715 -136 TWENTY-FOURTH AVE 2 OTLOWSKI, RAYMOND J & GALETTA, J 2447 136 TWENTY-FOURTH AVE SO SEASIDE PARK NJ 08752 1716 2316 BAY VIEW AVE 2 USA, BARBARA 238.01 PO BOX 33 C.01 / SEASIDE PARK NJ 08752.0033 1716 258 TWENTY-FOURTH AVE 2 PENTO, PAUL & AMY 238.02 / 258 TWENTY-FOURTH AVE C.02 SO SEASIDE PARK NJ 08752 1716 200 TWENTY-FOURTH AVE 4C KESSLER, SCOTT, MELISSA & TODD 2451 /

200 TWENTY-FOURTH AVE SO SEASIDE PARK, NJ

PAGE 1

08525

08831

08625

APPLICANT: 1506-1705-1 ADJACENT PROPERTY LISTING TAXING DISTRICT 06 BERKELEY TWP COUNTY 15 OCEAN PROPERTY ID PROPERTY LOCATION CLASS OWNERS NAME & ADDRESS DE LA PENA, ROSARIO T 1717.241 KINGS GATE CONDO A1 1 TWENTY-FOURTH ST A1 B1720,L5 101 SO SEASIDE PARK NJ 08752 KINGS GATE CONDO A2 CALLEGHER, ANTONIA 1717.241 2 В1720 L5 1 TWENTY-FOURTH AVE A2 102 / SO SEASIDE PARK NJ 08752 THIEL, RICHARD C JR 1717.241 KINGS GATE CONDO A4 2 B1720 L5 1 TWENTY-FOURTH AVE-C3 104 🦯 SO SEASIDE PARK NJ 08752 1717,241 KINGS GATE CONDO A5 MANTE, MARK & JILL 2 242 BELLVALE LAKES RD 105 / B1720/5 WARWICK NY 10990 1717.241 1 TWENTY-FOURTH AVE A6 DEANGELIS, JAMES E & JILL ANN KINGS GATE CONDO 29 21ST AVE UNIT 9 106 / SEASIDE PARK NJ 08752 1717,241 KINGS GATE CONDO B1 LANDOLINA INVESTMENT CO LP 27 ARVIDA DR 201 / B1720 L5 PENNINGTON NJ 08534 KINGS GATE CONDO B2 PUCCIO, MARIE 1717.241 2 202 / B1720 L5 1 TWENTY-FOURTH AVE # B2 SO SEASIDE PARK NJ 08752 1717.241 KINGS GATE CONDO B4 THIEL, RICHARD C JR ETAL 204 1 TWENTY-FOURTH AVE # C3 B 1720 L5 SO SEASIDE PARK NJ 08752 1717.241 TWENTY-FOURTH AVE B5 2 ANGELUS, JAMES P & ELIZABETH L 8 EAST PROSPECT STREET 205 / B1720 L5

2

15C

KINGS GATE CONDO B6

B1720 L5

CENTRAL AVE

PROPERTY ID PROPERTY LOCATION

1717.241

206 /

1750

HOPEWELL NJ

491A OLD NASSAU RD JAMESBURG NJ

STATE OF NEW JERSEY (DEP)

CLASS OWNERS NAME & ADDRESS

JOHN FITCH PLAZA TRENTON NJ

DI SEPIO, JOSEPH J & MARGUERITE

PAGE 1

6-30.31

TAXING DISTR	ADJACENT PROPERT	ry Lis	TING APPLICANT: 1506_1 COUNTY 15 OCEAN	750_1
PROPERTY ID	PROPERTY LOCATION	CLASS	OWNERS NAME & ADDRESS	
1719 2458 _	219 TWENTY-FOURTH AVE	2	ENCHURA, RICHARD & MARY A	NN
			METUCHEN NJ	08840
1719 2460 ,	223 TWENTY-FOURTH AVE	2	MC GOWEN, JOHN JOSEPH TRU 3598 PENNYROYAL RD PORT CHARLOTTE FL	
1719 2462 ·	227 TWENTY-FOURTH AVE	2		
2402				07869
1719 2464 °	231 TWENTY-FOURTH AVE	2	780 LEWIS LN	
4540	0.0.5			19002
2466°	235 TWENTY-FOURTH AVE	2	LEPIS, GERALD J & KATHLEE 402 OGDEN AVE JERSEY CITY NJ	
1719 2468 <sup>-</sup>	239 TWENTY-FOURTH AVE		SINISI, STEPHEN P & DARLE 2 DANSFIELD CT UPPER SADDLE RIVER NJ	
1719 2470 -	243 TWENTY-FOURTH AVE	2	FALZON, JOHN & KATHLEEN 14 DEERFIELD CT BASKING RIDGE NJ	07920
1719 2472 -	245 TWENTY-FOURTH AVE	2	GUARINO, MARK A 245 TWENTY-FOURTH AVE SO SEASIDE PARK NJ	08752
1719 2474 —	251 TWENTY-FOURTH AVE	2	SCHULTZ, WILLIAM I 251 TWENTY-FOURTH AVE SO SEASIDE PARK NJ	08752
1719 2476	253 TWENTY-FOURTH AVE	2	253 TWENTY-FOURTH AVE	08752
1720 4 ~	1 TWENTY-THIRD AVE	1	ISLAND BEACH ASSOC INC C/C 2308 OCEAN AVE SO SEASIDE PARK NJ	
			DA DEWSTOR LAKE NO	00/52

OCEAN COUNTY PLANNING BOARD 129 HOOPER AVE CN 2191 TOMS RIVER, NJ 08753 PAGE 2

121		<i>t</i>	FT FO	/	7
₩ 17 ₩ ¢ \$**	201 				
1711 222		•			
1782.22.17.17.17.17.17.17.17.17.17.17.17.17.17.		*			1
	Tana A	- market from	ļ.		£4.
<i>I</i> ∧V;	INSS INSS	' = .	TVA CAES		***************************************
Vot	<u>.</u> *				- 1
	1	a			j
	ra I	12 23 17 15 23 17 15 23 1 1 15 23 1 1 17 15 23 1 1 1 1 1 1 1 1 1 1 1 1 1 1 1 1 1 1 1	051715235		
1712	, ,	301	1715 235 1715 235 1715 235		27.0
¥ _4	1	100011	in a		1
# 1			1715 235 777	:	247
		р 1- 			
***			en t-	1	E -
Fig. 12 Fig. 12 Fig		41	- m /	ſ	1
			91 =	4	
N car for to	un F		9		
Million 1 2 無報 計画 20 2	भूग हैंन स	<b>;</b>		97 :- 97 :- 94 94 14	
25 / 25 /	60 to 10 to	ـــــــــــــــــــــــــــــــــــــ			}
<b>\$</b>		†: •	EARNEGAT	22 A	
pry or end of the property of	<u>।</u> व			*=10~	
	7 1 1 1 1 1 1 1 1 1 1 1 1 1 1 1 1 1 1 1	P   P   P   P   P   P   P   P   P   P			
2752 E713				01.01 01.01	
77 To 12 To	20 चर इस्ते (, रिक्	₽ K 1	- ,		į
1713 1773	왕(4) [전 전 [전 전	91:	Ionna		
	(1) (1) (1) (1) (1) (1) (1) (1) (1) (1)	81.50 81.50 81.50			
20 h		⊕ 12. ± 14. ± 14. ±		# 1	
5 (-	1175 1718 1716	0		<u>ه</u> اي ن	
		\$1.77		5.00	
	10 10 1	2	E an	Ľ.	
*			2476 Apr.		
To Mari	20:		<u> </u>	: /	



TANDINE 2	A 0.88 5	To the state of th
1719 1712 1712 1712 1713 1713 1715 1715 1715 1715 1715 1715	11/15 17/2 17/9 17/9 17/9 17/9 17/9 17/9 17/9 17/9	1710 1710 1710 1710 1710 1710 1710 1710

2 -

MUNICIPAL COMPLEX 627 Pinewald Keswick Road P.O. Box B Bayville, NJ 08721-0287

OFFICE OF THE TAX ASSESSOR Phone: (732) 244-7400 Fax: (732) 341-5944

## BERKELEY



# TOWNSHIP

### PUBLIC UTILITY LIST

To Whom It May Concern:

Pursuant to P.L. 1991, Chapter 245, approved August 7, 1991, the following is a list of the public utilities serving Berkeley Township to be notified.

The listing of any public utility company by this office shall not be construed as compliance with any provisions of the MUNICIPAL LAND USE LAW concerning notice to the public utility companies, as provided in the August 1991 amondment. Other utilities may exist and not all utilities listed service all areas of Berkeley Township. The applicant is responsible for verification and notification.

STATE OF NJ-DOT 1035 PARKWAY AVENUE TRENTON, N.J. 08618

OCEAN COUNTY PLANNING BOARD 129 HOOPER AVENUE TOMS RIVER, N.J. 08753

BERKELEY TOWNSHIP MUA 42 STATION ROAD BAYVILLE, N.J. 08721

UNITED WATER COMPANY 1451 ROUTE 37 WEST, SUITE 2 TOMS RIVER, N.J. 08755

SEASIDE HEIGHTS WATER COMPANY P.O. BOX 38 SEASIDE HEIGHTS, N.J. 0875 (

Very truly yours,

Eric L. Zanetti Tax Assessor GARDEN STATE PARKWAY NJ HIGHWAY AUTHORITY-PO BOX 5042 KING GEORGES ROAD WOODBRIDGE, N.J. 07095-5042

BERKELEY TOWNSHIP SEWERAGE AUTHORITY 255 ROUTE 9 BAYVILLE, N.J. 08721

AQUA NEW JERSEY INC. 10 BLACK FOREST ROAD HAMILTON, N.J. 08691

SHORE WATER COMPANY P.O. BOX 408 SEASIDE PARK, N.J. 08752 Any questions please call 1562-955-548

Marti

or e-mail

steve seymour @ harine com

REQ

Date:

TO: Ocean Township Tax Assessor

Kindly provide me, within seven days of receipt of this request, with a Certified List of Property Owners within 200 feet of the following block(s) & lot(s).

88

LOT(S):

3.04, 3.09, 3.12, 3.13, 3.14

95.01

1.19, 1.21, 1.22

A minimum fee of \$10.00 is required upon submission of this request. The total fee to be collected prior to issuing the list shall be the greater of \$10.00 or \$0.25 per line item (number of properties on list).

(201) 335-9341 PHONE:

SIGNATURE OF APPLICANT

Dave Brizzolara / HDR Inc.

NAME (PLEASE PRINT)

1 International Boulevard, 10th Floor MAILING ADDRESS

Mahwah. NJ 07495

95.01/1.03-1.08,24,1.15-1.22

# Township of Ocean 50 Railroad Avenue Waretown, NJ 08758

Martin W. Lynch, CTA Tax Assessor

609-693-3280 fax 609-242-8672

August 5, 2021

Dave Brizzolara HDR Inc. 1 International Blvd, 10<sup>th</sup> Fl Mahwah NJ 07495

Dear Mr. Brizzolara:

The attached is a certified list of properties within 200 feet of:

Block 88

Lots 3.04, 3.09, 3.12, 3.13 & 3.14

Block 95.01 Lots 1.19, 1.21 & 1.22

ladi W Synd

I hereby certify the attached information to be true and correct according to the records of the Ocean Township Tax Assessor's Office.

Martin W. Lynch Tax Assessor

Utilities located in and around Ocean Township to be notified are as follows.

Comcast PO Box 847

Toms River, NJ 08754

NJ Natural Gas PO Box 1464

Wall, NJ 07719

Connective Real Estate Dept 5100 Harding Hwy, Suite 399 Mays Landing, NJ 08330

Bell Atlantic 540 Broad Street Newark, NJ 07101 NJ DEP 1510 Hooper Ave Toms River, NJ 08753 Township of Ocean Public Works 50 Railroad Ave Waretown, NJ 08758

JCP&L

300 Madison Avenue

Ocean County MUA

PO Box P

Morristown, NJ 07962-1911 Bayville, NJ 08721

NJ Turnpike Authority

PO Box 5042

Woodbridge, NJ 07095

NJ DOT CN 600 Trenton, NJ 08625

Ocean County

Zip Code 08758	08758	08731	08758	08758	08758	08758	08758	08734	08758	08758	08731	08758
Owner Address City, State TOWNSHIP OF OCEAN SO RAILROAD AVE WARETOWN N3	GRANT, FRANCINE 1 CABLE RD WARETOWN NJ	VERGE, DAVID PO BOX 440 FORKED RIVER NJ	TOWNSHIP OF OCEAN (UTIL. DEPT.) 50 RAILROAD AVE WARETOWN NJ	HERSCH, JOHN J & HINES, TRACY 94 DOCK AVE WARETOWN NJ	REKOSIK, NICHOLAS P 96 DOCK AVE WARETOWN NJ	MOREJON, JORGE H JR 98 DOCK AVENUE WARETOWN NJ	PREBISH, EDWARD W & STACEY A 100 DOCK AVENUE WARETOWN NJ	MANGER, CHRISTINE M 12 HEMLOCK DRIVE LANOKA HARBOR NJ	CUMMINGS, SEAN B & DONNA L 104 DOCK AVE WARETOWN N3	HARGIS, WALTER W JR 143 BAY PKWY WARETOWN NJ	DELLAS, GEORGE 211 CLEARWATER DRIVE FORKED RIVER NJ	LANGE, ROBERT G JR & VIVIAN 2 SHORE DR WARETOWN NJ
Property Class 15C	7	2	15C	2	7	7	7	7	7	7	. 7	74
Property Location Additional Lot Additional Lot CABLE & BAY PARKWAY	1 CABLE ROAD	3 CABLE ROAD	145 BAY PARKWAY	94 DOCK AVENUE	96 DOCK AVENUE	98 DOCK AVENUE	100 DOCK AVENUE	102 DOCK AVENUE	104 DOCK AVENUE	143 BAY PARKWAY	141 BAY PARKWAY	139 BAY PARKWAY
Biock Lot Qual 85 1.02	1.03	1.04	85 2	31	32	33	34	35	36	37	38	39

-
2
$\overline{\circ}$
×
m
$\overline{\mathbf{z}}$
_
ш
O
Ž
ਕ
_
$\simeq$
⋖
>
Ψ.

Ocean County

- pog												
Zip Code	08758	08758	08758	08758	08758	08758	08758	08758	07086	08758	08758	08758
Owner Address City, State HENNEDY, WAGIH I & ELIZABETH W 1044 W BAY AVE BARNEGAT NJ	MILIUKAS, ANDREW J 133 BAY PKWY WARETOWN NJ	MITROSKY, AMY L 129 BAY PKWY WARETOWN NJ	MCCAFFREY, JAMES T & STACEY L 61 CENTRAL AVE WARETOWN NJ	STERLING, JOHN S 18 CENTRAL AVE WARETOWN NJ	BREITWEISER, DAVID M & MICHELE 20 CENTRAL AVE WARETOWN NJ	CEGLIE, ANTHONY & CARLO 22 CENTRAL AVE WARETOWN NJ	ESPOSITO, ALFONSE 24 CENTRAL AVE WARETOWN NJ	SPRUCE VALLEY LLC 26 CENTRAL AVENUE WARETOWN NJ	SAHMANOVIC, ISMET & ESAD 518 GREGORY AVE APT B407 WEEHAWKEN NJ	VASSALLO, ANTHONY E 32 CENTRAL AVENUE WARETOWN NJ	VASSALLO, ANTHONY E 32 CENTRAL AVENUE WARETOWN NJ	BRITO, AMANDA J 36 CENTRAL AVE WARETOWN NJ
Property Class 2	2	74	2	2	7	2	7	2	7	2	-	7
Property Location Additional Lot Additional Lot 135 BAY PARKWAY	133 BAY PARKWAY	129 BAY PARKWAY	61 CENTRAL AVENUE	18 CENTRAL AVENUE	20 CENTRAL AVENUE	22 CENTRAL AVENUE	24 CENTRAL AVENUE	26 CENTRAL AVENUE	28 CENTRAL AVENUE	32 CENTRAL AVENUE	34 CENTRAL AVENUE	36 CENTRAL AVENUE
Block Lot Qual 86	86	86 42.01	86 42.02	88	9	87 10	87	12	13.01	15.01	87 16	17

>
County
Ocean

VARIANCE REPORT

Zip Code 08758	80080	08758	08758	08758	08753	08758	08758	08758	08758	08758	08005	19128
Owner Address City, State SHERIDAN, BRITTANY M 40 CENTRAL AVE WARETOWN NJ	HUEBSCHER, JOANN 816 LONG BEACH BLVD SHIP BOTTOM NJ	CLINEMAN, ROBERT G JR 46 CENTRAL AVE WARETOWN NJ	VITKUSKE, VICTORIA 48 CENTRAL AVE WARETOWN NJ	PRESTON, ERIC J & ZURA, JESSICA R 50 CENTRAL AVENUE WARETOWN NJ	MANDRAKE PROPERTIES FLP 1407 ISABELLA CT TOMS RIVER NJ	CRANMER, JAMES 54 CENTRAL AVE WARETOWN NJ	LAUREIGH, MELISSA & JUSTIN 127 BAY PKWY WARETOWN NJ	FITTANTE, LORI A 123 BAY PKWY WARETOWN NJ	SOLLEDER, RYAN P & LAURA 117 BAY PARKWAY WARETOWN NJ	LIPPINCOTT, DONALD E JR 159 LIGHTHOUSE DR WARETOWN NJ	111 BAY PKW LLC 348 TUSCARORA AVE BARNEGAT NJ	BRYAN, THOMAS C 458 ROXBOROUGH AVE PHILADELPHIA PA
Property Class 2	7	2	7	7	2	2	7	7	7	2	7	74
Property Location Additional Lot Additional Lot 40 CENTRAL AVENUE	42 CENTRAL AVENUE	46 CENTRAL AVENUE	48 CENTRAL AVENUE	SO CENTRAL AVENUE	52 CENTRAL AVENUE	54 CENTRAL AVENUE	127 BAY PARKWAY	123 BAY PARKWAY	117 BAY PARKWAY	115 BAY PARKWAY	111 BAY PARKWAY	107 BAY PARKWAY
Block Lot Qual 87	87 19	87 20	87 21	87 22	87 23	24	87 25.01	87 27	87 29.01	30	32	33

	Zip Code 08758	08758	08758	08758	08758	08625	08758	9880	08625	08625	08625	08758	08625
Owner	Address City, State TUCCI, ANGELA 103 BAY PARKWAY WARETOWN NJ	FABOZZI, JOSEPH F 99 BAY PARKWAY WARETOWN NJ	DE LOS ANGELES, FRANKLIN 93 BAY PARKWAY WARETOWN NJ	ARMANGEON, JEANNIE 97 BAY PKWY WARETOWN NJ	COLON, BRANDON & POLING, ERIKA S 87 BAY PKWY WARETOWN NJ	NEW JERSEY NATURAL LANDS TRUST 22 SO CLINTON AVE CN 404 TRENTON NJ	KRINIC, EDWARD M 82 BAY PARKWAY WARETOWN NJ	SMICKLE, WALTER R 174 WASHINGTON ST PHILLIPSBURG NJ	NEW JERSEY NATURAL LANDS TRUST 22 SO CLINTON AVE CN 404 TRENTON NJ	NEW JERSEY NATURAL LANDS TRUST 22 SO CLINTON AVE CN 404 TRENTON NJ	NEW JERSEY NATURAL LANDS TRUST 22 SO CLINTON AVE CN 404 TRENTON NJ	MACKIE, JAMES J & PATRICIA E 150 BAY PARKWAY WARETOWN NJ	NEW JERSEY NATURAL LANDS TRUST 22 SO CLINTON AVE CN 404 TRENTON NJ
	Class 2	N	N	74	7	15C	8	2	15C	15C	15C	2	15C
Property Location	Additional Lot  103 BAY PARKWAY	99 BAY PARKWAY	93 BAY PARKWAY	97 BAY PARKWAY	87 BAY PARKWAY	BAY PARKWAY	82 BAY PARKWAY	84 BAY PARKWAY	BAY PARKWAY	BAY PARKWAY, OFF OF	BAY PARKWAY	150 BAY PARKWAY	BAY PARKWAY
Block	Qual 87 34	35	87 36.01	87 36.02	87 37.01	3.04	3.07	3.08	88 3.09	88 3.11	3.12	3.13	3.14

REPORT
VARIANCE

Zip Code 08625	08758	08758	08758	08758	08053	08758	07832	18960	08020	08758	08043	08724
Owner Address Ciby, State NEW JERSEY NATURAL LANDS TRUST 22 SO CLINTON AVE CN 404 TRENTON NJ	WOZNIAK, JEFFREY T 6 CABLE RD WARETOWN NJ	BULVANOSKI, ALAN 2 CABLE ROAD WARETOWN NJ	ROVITO, MICHAEL J & MILUSKA 4 CABLE RD WARETOWN NJ	FYRBERG, CHRISTOPHER & DIANE 5 CAPSTAN RD WARETOWN NJ	SCHAAF, STEVEN P & MICHELE A 14 AISLING WAY MARLTON NJ	1 CAPSTAN ROAD LLC 1 CAPSTAN ROAD WARETOWN NJ	MORE, ROBERT & VANESSA 25 STATION ROAD COLUMBIA NJ	LEHMAN, EDWARD H III & CAROL ANN 314 9TH ST SELLERSVILLE PA	POTTS, CHRISTOPHER ANDREW SR 101 CAMPBELL BLVD #17303 MANAHAWKIN NJ	KENNEDY, MARTHA & JAMES J I SANDS POINT RD WARETOWN NJ	LEWIS, KEVIN & RANDALL, STACY 129 WILLIAM FEATHER DR VOORHEES NJ	VITO, CHERYL LYNN 128 SOLAR DR BRICK NJ
Property Class 15C	N	2	~	7	7	7	2	2	7	24	7	~
Property Location Additional Lot Additional Lot BEACON DRIVE	6 CABLE ROAD	2 CABLE ROAD	4 CABLE ROAD	5 CAPSTAN ROAD	3 CAPSTAN ROAD	1 CAPSTAN ROAD	6 CAPSTAN ROAD	2 CAPSTAN ROAD	5 SANDS POINT ROAD	1 SANDS POINT ROAD	3 SANDS POINT ROAD	6 SANDS POINT ROAD
Block Lot Qual 88 4.01	17	18.01	89 18.02	90 15.01	90	90	91	91 20	92	92 18.01	92 18.02	93 16

$\vdash$
~
0
盃
Щ
$\alpha$
ш
$\overline{a}$
ž
ਰ
$\alpha$
3
>

Zip Code 08758	08731	08758	08536	08758	08758	08050	08867	08837	08758	08510	96790	08510
Owner Address Address Cily, State COLACCI, CAROL L 2 SANDS POINT ROAD WARETOWN NJ	BARA, LINDA R 1774 WOODSIDE RD FORKED RIVER NJ	BENNETT, JAMES M & LINDA L 181 BAY PKWY WARETOWN NJ	WACIEGA, MARK & VICKI 3 RED OAK DR PLAINSBORO NJ	WISNEWSKI, SAMUEL & JUDITH 5 PRIVATEER DRIVE WARETOWN NJ	HIMMELREICH, FRANCIS JR & MICHELLE 7 PRIVATEER DR WARETOWN NJ	O'MALLEY, MICHAEL & DOREEN PO BOX 51 MANAHAWKIN NJ	KALENDEK, KEVIN T ETALS 4 AIRPORT RD PITTSTOWN NJ	GREEN, MICHAEL & BARBARA 5 THERESA CT EDISON NJ	SCHEIDER, GLENN & CATHERINE 27 PRIVATEER DR WARETOWN NJ	VLAHOS, SPIROS 330 MILLSTONE ROAD CLARKSBURG NJ	BAY VIEW DEVELOPMENT LLC 893 MIDDLE RD KULA HI	VLAHOS, SPIROS 330 MILLSTONE RD CLARKSBURG NJ
Property Class 2	7	7	2	7	7	2	2	2	7	7	±.	1
Property Location Additional Lot Additional Lot 2 SANDS POINT ROAD	5 COMPASS ROAD	181 BAY PARKWAY	3 PRIVATEER DRIVE	5 PRIVATEER DRIVE	7 PRIVATEER DRIVE	9 PRIVATEER DRIVE	11 PRIVATEER DRIVE	13 PRIVATEER DRIVE	27 PRIVATEER DRIVE	26 PRIVATEER DR	12 PRIVATEER DR	10 PRIVATEER DR
Block Lot Qual 93	18	19	95.01 1.03	95.01	95.01 1.05	95.01 1.06	95.01	95.01 1.08	95.01 1.15	95.01	95.01	95.01 1.18

Zip Code	08625	08758	08758	08758	08758
Owner Address City, State PRIVATEER DRIVE LLC 14 YACHT CLUB COVE STATEN ISLAND NY	NEW JERSEY NATURAL LANDS TRUST 22 SO CLINTON AVE CN 404 TRENTON NJ	ROSSITER, JOAN & DONALD & CHRIS 325 BAY PARKWAY WARETOWN NJ	DANKER, WALTER A & DONNA M 191 BAY PKWY WARETOWN NJ	SCHOTT, WILLIAM J & WILLIAM P 6 COMPASS RD WARETOWN NJ	ROSS, JESSICA 4 COMPASS RD WARETOWN NJ
Property Class 1	15C	7	2	7	74
Property Location Additional Lot Additional Lot 2 PRIVATEER DR	BAY PARKWAY	325 BAY PARKWAY	191 BAY PARKWAY	6 COMPASS ROAD	4 COMPASS ROAD
Block Lot Qual 95.01 1.19	95.01	95.01	95.01	95.02	95.02 22.01



# Township of Lacey

### Assessor's Office

818 LACEY ROAD FORKED RIVER, NJ 08731

(609) 693-1100 Ext. 2242 • Fax (609) 693-4803 Web Site: www.LaceyTownship.org

e-mail address: Lacey.TaxAssessor@laceytownship.org

8/3/2021

#2021-92

REQUESTED LIST OF OWNERS OF PROPERTY IN LACEY TOWNSHIP THAT ARE WITHIN A 200 FOOT RADIUS OF:

BLOCK 100 LOT 1.05 BLOCK 1000 LOT 1 BLOCK 1001 LOT 4.02, 4.05, 4.06

LACEY TOWNSHIP TAX MAP PAGE(S) 4, 1, 53, 12.

I hereby certify that the attached is a correct list of names and addresses of owners of property within a 200 foot radius of:

BLOCK 100 LOT 1.05 BLOCK 1000 LOT 1 BLOCK 1001 LOT 4.02, 4.05, 4.06

LACEY TOWNSHIP TAX MAP PAGE(S) 4, 1, 53, 12.

Ed Seeger, JR., CTA

Tax Assessor Lacey Township

ES/Id

	Zip Code	08104	23602	08731	08731	08731	07753	01009	08731	08731	08092	13202	08731	08731
	Owner Address City, State	OYSTER CREEK ENVIRONMENTAL PROTECT 1 HOLTEC BLVD CAMDEN NJ	FERGUSON ENTERPRISES, INC 12500 JEFFERSON AVENUE NEWPORT NEWS, VA	BROOME, GEORGE R JR & RITCHIE, R 1209 CAPSTAN DRIVE FORKED RIVER, NJ	BROOME, GEORGE R JR & RITCHIE,R 1209 CAPSTAN DR FORKED RIVER NJ	BROOME, GEORGE R JR & RITCHIE,R 1209 CAPSTAN DR FORKED RIVER NJ	725 SOUTH MAIN LLC 90 WEST SYLVANIA AVENUE NEPTUNE CITY NJ	F BERBERABE REALTY LLC 71 FOREST HILLS WAY CEDAR GROVE NJ	TOWNSHIP OF LACEY 818 LACEY ROAD FORKED RIVER, NJ	TOWNSHIP OF LACEY 818 LACEY ROAD FORKED RIVER NJ	MATUSKA, JOHN L & CHERYL C 840 SOUTH MAIN STREET MAYETTA, NJ	FORKED RIVER PWR LLC %BARCLAY DAMON 125 EAST JEFFERSON SYRACUSE NY	LACEY SELF STORAGE LLC 703 OLD SHORE ROAD FORKED RIVER NJ	LACEY SELF STORAGE LLC PO BOX 566 FORKED RIVER NJ
	Property Class	<b>-</b>	44	ı.	ī	1	4 <b>4</b>	4 <b>A</b>	15C	15C		48	4 B	-
	Property Location Additional Lot Additional Lot	SO MAIN ST 1.03 & 6.01 RIPARIAN	737 SO MAIN STREET	SO MAIN STREET	SOUTH MAIN STREET	SOUTH MAIN STREET	725 SOUTH MAIN STREET	717 SOUTH MAIN STREET DOLLAR GENERAL	OLD RR RIGHT OF WAY	N SIDE OYSTER CREEK LOT 2	CEDAR SWAMP	REAR OF SO MAIN ST	703 OLD SHORE ROAD	OLD SHORE ROAD
(1)	Block Lot Qual	100 1.05	1.01	109 2.02	2.04	109 2.05	110	113 14	1.01	1001 1	1001 3	1001	1002 1.02	1002 1.05

	Ć	3
•	C	
	=	2
i	Ç	
١	•	,
•	¢	
1	ŋ	Ų
1	Ų	Ų
	5	í
•		7

		Zip Code	07753	010359589	08731
Owner	Address	City, State	BONBAR, LLC 90 WEST SYLVANIA AVENUE NEPTUNE CITY NJ	UNITED STATES OF AMERICA 300 WESGATE CENTER DRIVE HADLEY MA	TOWNSHIP OF LACEY 818 LACEY ROAD FORKED RIVER, NJ
	Property	Class	<b>H</b>	15C	15C
Property Location	Additional Lot	Additional Lot	W OF RTE 9	EAST OF PARKWAY	OLD SHORE ROAD
Block	ŗ	Qual	1002 5.01	1002 6.01	1002.01 1.01

To the best of my knowledge, the following Utilities service properties in Lacey Township.

AT&T

Comcast Cable 830 Route 37

1 AT&T Way Toms River, NJ 08755 Bedminster, NJ 07921

New Jersey Natural Gas P.O. Box 1464 Wall, NJ 07719

Jersey Central Power & Light 300 Madison Avenue Morristown, NJ 07960-1911

Verizon 540 Broad Street Newark, NJ 07102

New Jersey DEP 1510 Hooper Avenue Toms River, NJ 08753

Lacey Twp MUA P. O. Box 205 Forked River, NJ 08731

Ocean County MUA P.O. Box "P" Bayville, NJ 08721

New Jersey DOT CN 600 Trenton, NJ 08625 New Jersey Turnpike Authority P.O. Box 5042 581 Main Street Woodbridge, NJ 07095-5042 (Includes Garden State Parkway)



# Township of Lacey

## Assessor's Office

818 LACEY ROAD FORKED RIVER, NJ 08731 (609) 693-1100 Ext. 2242 Web Site: www.LaceyTownship.org

4/29/2022

#### #2022-91

REQUESTED LIST OF OWNERS OF PROPERTY IN LACEY TOWNSHIP THAT ARE WITHIN A 200 FOOT RADIUS OF:

BLOCK 100 LOT 1.06 & 20.02 RIPARIAN: OYSTER CREEK ENVIRONMENTAL PROTECT 1 HOLTEC BLVD CAMDEN NJ 08104

BLOCK 100 LOT 1.07 NJ DEPT OF TRANSPORTATION PO BOX 600 TRENTON, NJ 08625

BLOCK 101 LOT 1.02 OYSTER CREEK ENVIRONMENTAL PROTECT 1 HOLTEC BLVD CAMDEN NJ 08104

LACEY TOWNSHIP TAX MAP PAGE(S) 1, 2, 2.01, 3,3.01, 3.02, 3.03, 3.04, 6.

I hereby certify that the attached is a correct list of names and addresses of owners of property within a 200 foot radius of:

BLOCK 100 LOTS 1.06 & 20.02 RIPARIAN BLOCK 100 LOTS 1.07 BLOCK 101 LOTS 1.02

LACEY TOWNSHIP TAX MAP PAGE(S) 1, 2, 2.01, 3,3.01, 3.02, 3.03, 3.04, 6

Ed Seeger, JR., CTA

Tax Assessor Lacey Township

Est Seeger J.

Colonia de la compositación de la colonia Colonia de la colonia della co

ngo (Pask)

, REGLES, PRESENCIER CONTRACTOR (S) AS PERSONALES DE PRESENCIER DE PROPERCIONALES CONTRACTOR (PRESENCIER DE PR CARRE MATERIAL A SECURDOR SOLUTION (S) CONTRACTOR (S) CONTRACTOR (S) CONTRACTOR (S) CONTRACTOR (S) CONTRACTOR (

> SARAF (60 no 100 on 100 previous) Para esabeles de para el para el pertent Period (70 on 120 on 120

> > HERWINSON FOR LOW MANAGERY COMPANIEN STRENGT FRANCE AND ARREST MERKENNER AND ARROYS

STORY OF THE TRANSPORTATION OF THE TRANSPORTED TO THE TRANSPORTATION OF THE TRANSPORTATI

ાં તે ત્રિયાની પાણીસ પ્રદુષ્ટ્રાસ પાસ પાસ કર્યો છે. જે તે પાસ પાસ કરતા છે. જે કરતા છે. જે જે તે પાસ જે તે તે પ

the first of the second of the

SECT A SECULTE ECHT IN THE ECHT ENER ENER TELEGREPO FOTELES. SECCETIO ECHT EUN TO

वोत्पृष्टे । मधीसम्बद्धस्य मधान अधिक हे बहुद्धहोत्र । अधिक । । दे व्यक्त विकास मध्य । अधिक विकास

El Sample

The Attack of the property of the Attack of

ZIp Code 08104	08732	08731	08753	08731	08731	19030	07110	109832206	08731	08731	07205	08731
Owner Address Address City_State OYSTER CREEK ENVIRONMENTAL PROTECT 1 HOLTEC BLVD CAMDEN NJ	HERLIHY, JOHN P INC MPP PO BOX 1413 ISLAND HEIGHTS NJ	DE YONKER, JOSEPH & LAURA 255 ROUTE 9 FORKED RIVER NJ	1225 ORLANDO LLC 1905 ROUTE 37 EAST TOMS RIVER NJ	KLOSTERHOFF, MATTHEW & LAUREN 1223 ORLANDO DR FORKED RIVER NJ	TOWNSHIP OF LACEY 818 LACEY ROAD FORKED RIVER, NJ	CONNER, EDMON & JENNIFER 524 S QUEEN ANNE DRIVE FAIRLESS HILLS PA	HURRING, ROBERT C & SUZANNE 71 N SPRING GARDEN AVE NUTLEY NJ	TAGLIAFERRO, M ET ALS C/O SOEHNEL,V 3 PIERMONT STREET TAPPAN, NY	BAUERNHUBER, CHARLES J & DIANE 1100 ALBATROSS COURT FORKED RIVER NJ	WELSHMAN, KENNETH & JENNIFER 1101 ALBATROSS CT FORKED RIVER NJ	CARVAJAL, DANILO 360 BLOY STREET HILLSIDE NJ	SALIBA, KEVIN & KRISTIE 1112 ALBATROSS COURT FORKED RIVER NJ
Property Class 1		2		7	15C	7	7	7	7	2	7	7
Property Location Additional Lot Additional Lot SO MAIN ST 1.03 & 6.01 RIPARIAN	ORLANDO DRIVE	1227 ORLANDO DRIVE	1225 ORLANDO DRIVE	1223 ORLANDO DRIVE	740 P SANDY HOOK DRIVE	1032 ORLANDO DRIVE	1034 ORLANDO DRIVE	1036 ORLANDO DRIVE	1100 ALBATROSS COURT	1101 ALBATROSS COURT	1111 ALBATROSS COURT	1112 ALBATROSS COURT
Block Lot Qual 100	100 21.03	100 21.04	100 21.05	100 21.06	101 1.03	101.12 47	101.12 48	101.12 49	101.12 50	101.12 51	101.12 62	101.12 63

Zip Code	08701	07421	75039	08731	08731	08731	08731	08731	08731	07928	08731	08731
Owner Address City, State FIGART, WILLIAM P 1100 ORLANDO DRIVE FORKED RIVER NJ	SCHACHNER, JOEL 1776 AVE OF THE STATES LAKEWOOD NJ	LISNAY, MARK JAMES & BONITA GAIL 44 WAYSIDE RD HEWITT NJ	MTGLQ INVESTORS L P 6011 CONNECTION DRIVE IRVING TX	BEROSH, GEORGE J 1102 EGRET CT FORKED RIVER NJ	HAVENS, MARY H 1103 EGRET COURT FORKED RIVER, NJ	RYLAK, KENNETH JAMES 1104 EGRET CT FORKED RIVER NJ	GUADAGNINO, ANTHONY & CYRA 1105 EGRET COURT FORKED RIVER NJ	STEINHILBER, JOHN D 1106 EGRET CT FORKED RIVER NJ	FIZZAROTTI, LOUIS 1107 EGRET COURT FORKED RIVER NJ	KUCHMY, WALTER R 197 NOE AVENUE CHATHAM NJ	MAY, CHARLES & MARY 1764 WOODSIDE ROAD FORKED RIVER NJ	WADE, JOHN W JR & KIMBERLY 1110 EGRET COURT FORKED RIVER, NJ
Property <u>Class</u> 2	7	2	7	7	7	7	7	7	7	7		7
Property Location Additional Lot Additional Lot 1100 ORLANDO DRIVE	1102 ORLANDO DRIVE	1100 EGRET COURT	1101 EGRET COURT	1102 EGRET COURT	1103 EGRET COURT	1104 EGRET COURT	1105 EGRET COURT	1106 EGRET COURT 72	1107 EGRET COURT	1108 EGRET COURT	1109 EGRET COURT	1110 EGRET COURT
Block Lot Qual 101.12 64	101.12 65	101.12 66	101.12 67	101.12 68	101.12 69	101.12 70	101.12 71	101.12 73	101.12 74	101.12 75	101.12 76	101.12 77

VARIANCE REPORT

Zip Code	08731	07853	08731	08731	08731	08731	19056	08731	08731	08731	08731	08731
Owner Address City, State BRENNAN, MICHELLE L 879 RIVER RD PISCATAWAY, NJ	OSLE, ROBERT & MARYANN 1112 EGRET COURT FORKED RIVER NJ	FANIA, PHYLLIS R 12 MARKHAM DRIVE LONG VALLEY NJ	HUGHES, MANUEL & ELIZABETH 1106 ORLANDO DRIVE FORKED RIVER NJ	PROFICO, DOMINICK & LAURA 1200 GREBE COURT FORKED RIVER NJ	MAHER, WILLIAM 1201 GREBE COURT FORKED RIVER NJ	LOPEZ, VINCENT J 1211 GREBE COURT FORKED RIVER, NJ	WARSHEFSKI, JULIE & PAUL 6 UNITY TURN LEVITTOWN PA	STELLATO, MICHAEL 1 & BARBARA J 1200 ORLANDO DRIVE FORKED RIVER, NJ	VALENDO, FRANCES GEORGE 1202 ORLANDO DRIVE FORKED RIVER NJ	DELPIANO, JUSTIN & ASHLEY 1200 PLOVER COURT FORKED RIVER NJ	PILOTO, ANTHONY & LISA 1201 PLOVER COURT FORKED RIVER, NJ	ELDERSHAW, THOMAS & DEAMICIS, A 1211 PLOVER COURT FORKED RIVER NJ
Property <u>Class</u> 2	2	7	2	7	7		7	7	7	7	7	7
Property Location Additional Lot Additional <u>Lot</u> 1111 EGRET COURT	1112 EGRET COURT	1104 ORLANDO DRIVE	1106 ORLANDO DRIVE	1200 GREBE COURT	1201 GREBE COURT	1211 GREBE COURT	1212 GREBE COURT	1200 ORLANDO DRIVE	1202 ORLANDO DRIVE	1200 PLOVER COURT	1201 PLOVER COURT	1211 PLOVER COURT
Block Lot <u>Qual</u> 101.12 78	101.12 79	101.12 80	101.12 81	101.12 82	101.12 83	101.12 94	101.12 95	101.12 96	101.12 97	101.12 98	101.12 99	101.12 110

Zip Code08731	08731	08731	08731	08731	08731	08731	08731	08731	19312	08731	08731	08731
Owner Address City, State PASKO, THOMAS & BRZOZOWSKI, JANET 1212 PLOVER COURT FORKED RIVER, NJ	REILLY, EUGENE J 1204 ORLANDO DR FORKED RIVER NJ	ALESSI, ANTHONY & MARTHA 1206 ORLANDO DRIVE FORKED RIVER NJ	CAMPBELL,THOMAS G JR & L K ET ALS 1200 PENGUIN COURT FORKED RIVER NJ	DIAS, JASON A 1201 PENGUIN COURT FORKED RIVER NJ	DIAS, JASON 1211 PENGUIN COURT FORKED RIVER NJ	DEHAAS, WILKE M & SHARON L 1212 PENGUIN COURT FORKED RIVER, NJ	GARRIGAN, JOHN J & KATHLEEN J 1208 ORLANDO DRIVE FORKED RIVER NJ	IRWIN, PATRICK & JOANN 1210 ORLANDO DRIVE FORKED RIVER NJ	WEITZMAN, DEAN 247 LEOPARD ROAD BERWYN PA	ROBERTS, JOSEPH & DEBORAH 1201 SKIMMER CT FORKED RIVER, NJ	WHITEBREAD, TODD & KAREN 1211 SKIMMER COURT FORKED RIVER NJ	MC CAUGHLEY, PETER 1212 SKIMMER CT FORKED RIVER NJ
Property Class 2	2	2	7	7	2	7	7	7	7	2	2	2
Property Location Additional Lot Additional Lot 1212 PLOVER COURT	1204 ORLANDO DRIVE	1206 ORLANDO DRIVE	1200 PENGUIN COURT	1201 PENGUIN COURT	1211 PENGUIN COURT	1212 PENGUIN COURT	1208 ORLANDO DRIVE	1210 ORLANDO DRIVE	1200 SKIMMER COURT	1201 SKIMMER COURT	1211 SKIMMER COURT	1212 SKIMMER COURT
Block Lot Qual 101.12	101.12 112	101.12 113	101.12 114	101.12 115	101.12 126	101.12 127	101.12 128	101.12 129	101.12 130	101.12 131	101.12 142	101.12 143

ь
œ
0
٥
Ų,
œ
ш
ū
Ž
⋖
=
œ
⋖
>

Zip Code	08731	07302	08731	08731	07072	08731	08077	08731	08731	08003	08731	08731
Owner Address City, State GLITA, MICHAEL & JOAN D PO BOX 1128 LITTLE FALLS NJ	JORDAN, DALLAS J & JANET 1214 ORLANDO DRIVE FORKED RIVER, NJ	LISCIO, CHRISTOPHER D & RUOWEN T 46 W HAMILTON PLACE JERSEY CITY NJ	SAVIETTA, STEVEN 1201 GANNETT COURT FORKED RIVER NJ	KOPCHAK, CLYDE T & WENDY ANN 1211 GANNET COURT FORKED RIVER NJ	BERTA, THOMAS & JOANNE 12 CARLYLE COURT CARLSTADT NJ	KIEVIT, JEFFREY S 1216 ORLANDO DR FORKED RIVER NJ	FINIZIE, ROSE M 709 FOXCROFT DRIVE CINNAMINSON NJ	WILLIAMS, MICHAEL J & SANDRA G 1200 SPOONBILL CT FORKED RIVER NJ	SWEETMAN, ROBERT M & MARYELLEN 1201 SPOONBILL COURT FORKED RIVER NJ	FIORELLA, JOHN V & JOAN L 103 MEWS LANE CHERRY HILL NJ	DEARANI, LOUIS & LORRAINE 1212 SPOONBILL CT FORKED RIVER NJ	CHRISTOFI, ZACHARIAS N 1220 ORLANDO DR FORKED RIVER NJ
Property <u>Class</u> 2	7	2	<b>7</b>	2	7	7	7	7	2	7	. 7	2
Property Location Additional Lot Additional Lot 1212 ORLANDO DRIVE	1214 ORLANDO DRIVE	1200 GANNET COURT	1201 GANNET COURT	1211 GANNET COURT	1212 GANNET COURT	1216 ORLANDO DRIVE	1218 ORLANDO DRIVE	1200 SPOONBILL COURT	1201 SPOONBILL COURT	1211 SPOONBILL COURT	1212 SPOONBILL COURT	1220 ORLANDO DRIVE
Block Lot Qual 101.12	101.12 145	101.12 146	101.12 147	101.12 158	101.12 159	101.12 160	101.12 161	101.12	101.12 163	101.12 174	101.12 175	101.12 176

Zip Code 08724	08731	07010	08731	08731	08731	08731	08731	08731	08731	08731	08731	08731
Owner Address Address City., State MADDATU, ELENITO & ROSE MYLAINE 742 DURHAM TER BRICK NJ	INSERRA, JOSEPHINE 1224 ORLANDO DR FORKED RIVER NJ	INDJEIAN, GARABED & DIANE 410 NELSON AVE CLIFFSIDE PARK, NJ	SGROI, BERNADETTE 6 CLUBHOUSE CIRCLE FORKED RIVER NJ	JOHNSON, ROBERT E JR & GINA C 5 CLUBHOUSE CIRCLE FORKED RIVER, NJ	GRAY, ROBERT W JR 4 CLUBHOUSE CIRCLE FORKED RIVER NJ	SCHLOTTFELD, JESSICA 3 CLUBHOUSE CIRCLE FORKED RIVER NJ	SCHOENEBERG, DANE G 2 CLUBHOUSE CIRCLE FORKED RIVER, NJ	KITSON, EDWARD 909 CLUBHOUSE DRIVE FORKED RIVER NJ	MERCADO, NICKOLAS Z & ERIN A 911 CLUBHOUSE DRIVE FORKED RIVER NJ	SOMODI, ALBERT J 5 GULL COURT FORKED RIVER NJ	PIRCHER, RICHARD M & MAUREEN K 4 GULL COURT FORKED RIVER, NJ	ZITANI, RICHARD & DAWN 13 GULL COURT FORKED RIVER NJ
Property <u>Class</u> 2	7	7	7	7	7	7	7	7	7	7	7	7
Property Location Additional Lot Additional Lot 1222 ORLANDO DRIVE	1224 ORLANDO DRIVE	1226 ORLANDO DRIVE	6 CLUBHOUSE CIRCLE	S CLUBHOUSE CIRCLE	4 CLUBHOUSE CIRCLE	3 CLUBHOUSE CIRCLE	2 CLUBHOUSE CIRCLE	909 CLUBHOUSE DRIVE	911 CLUBHOUSE DRIVE	S GULL COURT	4 GULL COURT	3 GULL COURT
Block Lot Qual 101.12 177	101.12 178	101.12 179	104	104	104 13	104	104 15	104 16	104	104	104	104 20

Zip Code 08731	08731	08731	07452	08731	08701	08731	08731	08731	08731	08731	08731	08731
Owner Address Address City, State KAEFER, ELISE MARIE & ZACHARY 2 GULL COURT FORKED RIVER NJ	GAME, VICTOR BARRERA 1 GULL COURT FORKED RIVER NJ	AVALLONE, ALEXIS 6 OSPREY COURT FORKED RIVER NJ	DEDEIAN, ARA FAMILY TRUST ETAL 93 OXFORD PL GLEN ROCK NJ	HEIMBOLD, GREGORY P 4 OSPREY COURT FORKED RIVER, NJ	IP REALTY LLC 1424 TOWER STREET LAKEWOOD NJ	GRAY, CATHERINE 2 OSPREY CT FORKED RIVER NJ	ZUNIGA, CARLOS R & RICARDO M 1 OSPREY COURT FORKED RIVER NJ	PUZZO, NICHOLAS R 6 PUFFIN CT FORKED RIVER NJ	APFEL, ANDREW 5 PUFFIN COURT FORKED RIVER NJ	LACARRUBBA, JOSEPH C 4 PUFFIN COURT FORKED RIVER NJ	MAYO, JENNIFER 3 PUFFIN COURT FORKED RIVER NJ	RAE, JOHN & SWEENEY, BETH ANN 2 PUFFIN COURT FORKED RIVER, NJ
Property Class 2	<b>7</b>		7	7	7	<b>6</b>	7	2	7	7	7	2
Property Location Additional Lot Additional Lot 2 GULL COURT	1 GULL COURT	6 OSPREY COURT	5 OSPREY COURT	4 OSPREY COURT	3 OSPREY COURT	2 OSPREY COURT	1 OSPREY COURT	6 PUFFIN COURT	5 PUFFIN COURT	4 PUFFIN COURT	3 PUFFIN COURT	2 PUFFIN COURT
Block Lot Qual 104 21	104 22	104 23	104 24	104 25	104 26	104 27	104 28	104 29	104 30	104 31	104	104 33

-
~
ō
盂
팹
虿
щ
$\overline{\sigma}$
4
⋖
$\mathbf{z}$
7
=
_

Zip Code 08734	08731	08731	08731	08731	08731	08731	08731	08731	08731	08731	08731	08731
Owner Address City, State MOREAU, BARBARA TRUST 714 HAZELTON AVENUE LANOKA HARBOR NJ	WAGHER, MICHAEL E & GAIL A 6 HERON CT FORKED RIVER NJ	MATHER, TYLER & KATIE L 5 HERON COURT FORKED RIVER NJ	HIPPE, STEVEN G 4 HERON COURT FORKED RIVER NJ	BROWN, ROBERT 3 HERON COURT FORKED RIVER NJ	BRITTON, JUSTIN T 2 HERON COURT FORKED RIVER NJ	MASON, MATTHEW E & ROSEMARY A 1 HERON COURT FORKED RIVER NJ	HUGHES, RAPHAEL M JR & DIANNE B 1195 CAPSTAN DRIVE FORKED RIVER, NJ	BUCKLES, JENNIFER 1027 ORLANDO DRIVE FORKED RIVER NJ	LARAMEE, PAULA & HOWARD C 1029 ORLANDO DRIVE FORKED RIVER NJ	MC MANIMON, PATRICK & SUSAN 711 MEADOW LANE FORKED RIVER NJ	LAURETTA, JASON & KYLEEN 710 MEADOW LANE FORKED RIVER, NJ	PENA, MIGUEL & SUZANNE 709 MEADOW LANE FORKED RIVER NJ
Property <u>Class</u> 2	8	8	7	7	8	7	2	Ν	8	2	2	
Property Location Additional Lot Additional Lot 1 PUFFIN COURT	6 HERON COURT	5 HERON COURT	4 HERON COURT	3 HERON COURT	2 HERON COURT	1 HERON COURT	1011 CLUBHOUSE DRIVE	1027 ORLANDO DRIVE	1029 ORLANDO DRIVE	711 MEADOW LANE	710 MEADOW LANE	709 MEADOW LANE
Block Lot Qual 104 34	104 35	104 36	104 37	104 38	104 39	104 40	104	104 42	104 43	143 1.03	143 1.04	143 1.05

₽	
ğ	
黑	
R	
ZAR	
_	

Zip Code	08731	08731	08104
Owner Address City, State	KODKIGOEZ, KATMOND A 708 MEADOW LANE FORKED RIVER NJ	TOWNSHIP OF LACEY 818 LACEY ROAD FORKED RIVER, NJ	OYSTER CREEK ENVIRONMENTAL PROTECT 1 HOLTEC BLVD CAMDEN NJ
Property Class	7	15C	48
Property Location Additional Lot Additional Lot	JOS MEADOW LANE	OLD RR RIGHT OF WAY	800-804 SOUTH MAIN ST
Block Lot Qual	1.06	1000	1001

To the best of my knowledge, the following Utilities service properties in Lacey Township.

Comcast Cable 830 Route 37

AT&T 1 AT&T Way Toms River, NJ 08755 Bedminster, NJ 07921

New Jersey Natural Gas P.O. Box 1464 Wall, NJ 07719

Jersey Central Power & Light 300 Madison Avenue Morristown, NJ 07960-1911

Verizon 540 Broad Street Newark, NJ 07102 New Jersey DEP 1510 Hooper Avenue Toms River, NJ 08753

Lacey Twp MUA P. O. Box 205 Forked River, NJ 08731 Ocean County MUA P.O. Box "P" Bayville, NJ 08721

New Jersey DOT CN 600 Trenton, NJ 08625 New Jersey Turnpike Authority P.O. Box 5042 581 Main Street Woodbridge, NJ 07095-5042 (Includes Garden State Parkway)



# **TOWNSHIP OF UPPER**

P.O. BOX 205 • TUCKAHOE, NEW JERSEY 08250 • 609-628-2011 • FAX: 609-628-1836

June 21, 2022

HDR Engineering Attn: Deidra Valianti

1 International Boulevard, 10th Floor, Suite 1000

Mahwah, NJ 07495

RE: Certified List of Property Owners – Block 736 Lot 46

Block 479 Lot 76

MAYOR CURTIS T. CORSON, JR.

Revenue and Finance, Emergency Management, Housing, Engineering, Clerk's Office, Zoning and Planning, and Construction Code

DEPUTY MAYOR JAY NEWMAN

Public Safety, Animal Control, Division of EMS, and Lifeguards

COMMITTEE MEMBER JOHN D. COGGINS

Municipal Court and Personnel

COMMITTEE MEMBER KIMBERLY R. HAYES

Sports and Recreational Programs and Public Buildings and Grounds

**COMMITTEE MEMBER** 

MARK E. PANCOAST

Department of Public Works, Information Technology, and Communications

TOWNSHIP CLERK BARBARA L. YOUNG, RMC

Dear Ms. Valianti:

In compliance with the provisions of the Municipal Land Use Law, P.L. 1975, Chapter 291, listed on the attached sheet are the property owners within a 200 foot radius of the above listed Block and Lot.

The following properties and streets are also within 200 feet of your property.

**Upper Township Roads** 

Cedar Hollow Court

Clay Avenue

Harding Avenue

Heritage Drive

Highland Avenue

Lincoln Avenue

Mapleshade Lane

Spencer Avenue

Wilkie Boulevard

Township of Upper

PO Box 205

Tuckahoe, NJ 08250

**County Roads** 

Roosevelt Blvd CR 623

Cape May County Planning Board

4 Moore Rd., DN 309

Cape May Court House, NJ 08210

**State Roads** 

NJSH Route 9

State of New Jersey

Department of Transportation

PO Box 600

1035 Parkway Avenue Trenton, NJ 08625

# Railroad

Conrail

Consolidated Rail Corp 2 Commerce Square 2001 Market St, 29<sup>th</sup> Fl Philadelphia, PA 19103

# Waterways

Great Egg Harbor Bay

Peck Bay

U.S. Army Corps of Engineers Philadelphia District

100 Penn Square East Philadelphia, PA 19107

New Jersey DEP - Land Use Management

401 E. State St. Floor 7

PO Box 402

Trenton, NJ 08625-0402

Should you have any questions concerning this list, please contact my office at once.

Very truly yours,

Barbara L. Young, RMC

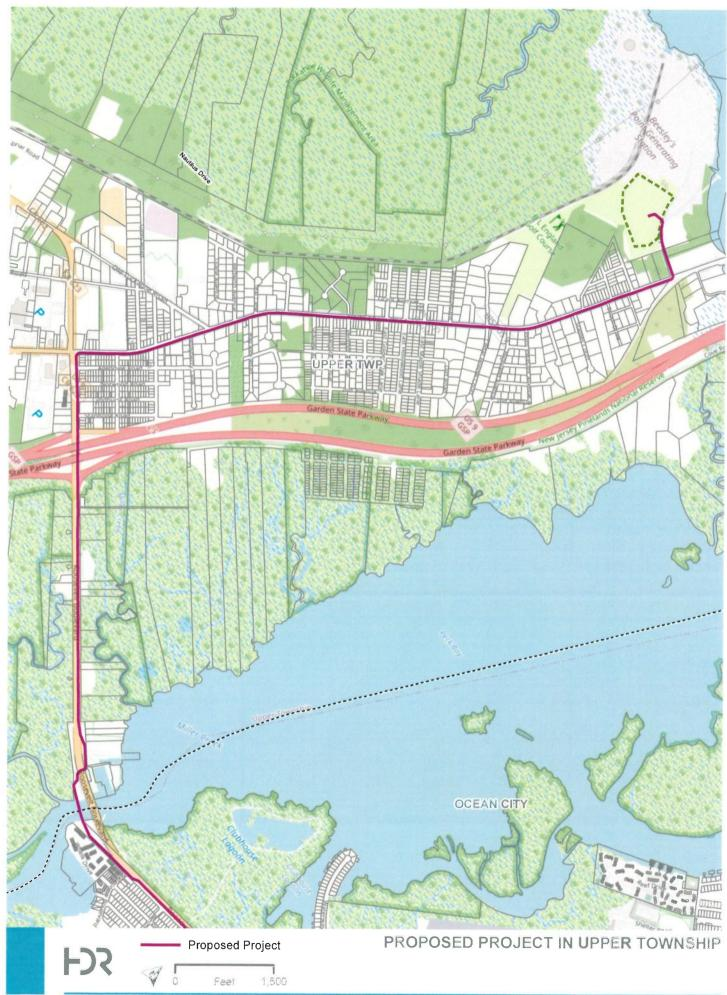
Municipal Clerk

.

BLY/jem Enclosures

				, Upper Township, Layer: Adjoining Properties, E	Buffer Distance: 200 foot, Created o	n: 06/20/2022	
	Lot	Qua	Location	Owners	Address	City\State	ZipCode
479	73		BEESLEY'S POINT	DEP	401 E STATE ST CN 412	TRENTON, NJ	08625
479	74 75		BEESLEY'S POINT	BEESLEY'S POINT DEVELOPMENT GROUP	5857 FISHER RD	EAST SYRACUSE, NY	13057
479 479	75 76		FORK CREEK	TOWNSHIP OF UPPER	POBOX 205	TUCKAHOE, NJ	08250
479	76.01		900 NORTH SHORE RD RIPARIAN GRANT	BEESLEY'S POINT DEVELOPMENT GROUP BEESLEY'S POINT DEVELOPMENT GROUP	5857 FISHER RD	EAST SYRACUSE, NY	13057
479	77		27 WILKIE BLVD	HALE, TOM & KAREN	5857 FISHER RD	EAST SYRACUSE, NY	13057
479	79		21 WILKIE BLVD	COHEN, ALAN L & HAYNER, DAWN L	4 SHERWOOD CT 218 S BALDWIN AVE	HILLSBOROUGH, CA RIDLEY PARK, PA	94010 19078
479	88.01		604 NORTH SHORE RD	MILLS, KATHLEEN M & JONATHAN, R MLL	604 N SHORE RD	BEESLEYS POINT, NJ	08233
479	88.02		3 HERITAGE DR	ROMANINI, LOU & KERI	3 HERITAGE DR	BEESLEY'S POINT, NJ	08223
479	88.03		5 HERITAGE DR	WALKER, PATRICK & BRITTANY	5 HERITAGE DR	MARMORA, NJ	08223
479	88.04		7 HERITAGE DR	LICHTENSTEIN, RUSSELL L	7 HERITAGE DR	MARMORA, NJ	08223
479	88.05		9 HERITAGE DR	CHRISTENSEN, JAN F & MARGARET	9 HERITAGE DR	BEESLEYS POINT, NJ	08223
479	88.06		10 HERITAGE DR	MARKS, RONALD L & KAREN J	10 HERITAGE DR	MARMORA, NJ	08223
479	88.07		8 HERITAGE DR	SEDBERRY, KENNETH & LINDA ANN	8 HERITAGE DR	BEESLEYS POINT, NJ	08223
479	88.08		6 HERITAGE DR	ROLLER, KEITH CHARLES & BONNIE LYNN	6 HERITAGE DR	BEESLEYS POINT, NJ	08223
479	90		544 NORTH SHORE RD	MURPHY, BENEDICT	544 NORTH SHORE RD	BEESLEY'S POINT, NJ	08223
479 479	91 94.01		618 NORTH SHORE RD	HOROWITZ, JERRY A & CASEY, ELIZABETH	618 NORTH SHORE RD	BEESLEYS POINT, NJ	08223
479 479	94.01		NORTH SHORE RD	BEESLEY'S POINT DEVELOPMENT GROUP	5857 FISHER RD	EAST SYRACUSE, NY	13057
479	95		624 NORTH SHORE RD 700 NORTH SHORE RD	SNYDER, SCOTT DOUGLASS	741 NORTH SHORE RD	BEESLEYS POINT, NJ	08223
479	101		15 HARDING AVE	SNYDER, SCOTT D SR TRUSTEE RILEY, GEORGE & JANE	700 NORTH SHORE RD	BEESLEYS POINT, NJ	08223
479	102		9 HARDING AVE	HARP, PETER	15 HARDING HWY POBOX 116	BEESLEY'S POINT, NJ	08223
479	103		5 HARDING AVE	BRITTIN, JOHN R & TERESA C	P O BOX 888	MARMORA, NJ MARMORA, NJ	08223 08223
479	105		830 NORTH SHORE RD	MITCHELL, JOHN S & CHARLOTTE L	2 BEESLEYS PL	MARMORA, NJ	08223
479	106.01		840 NORTH SHORE RD	TOWER, TIMOTHY L	121 HARBOR RD	BEESLEY'S POINT, NJ	08223
479	106.02		850 NORTH SHORE RD	TOWER, DEBRA V	121 HARBOR RD	BEESLEY'S POINT, NJ	08223
479	107		CLAY AVE	GRUNDBORG, JEAN HARRIET @KEN	1208 26TH ST. SO	ARLINGTON, VA	22202
479	107.01		CLAY AVE	GRUNDBORG, JEAN HARRIET @KEN	1208 26TH ST. SO	ARLINGTON, VA	22202
479	108		912 NORTH SHORE RD	912 NORTH SHORE ROAD, LLC	547 SUNNY AVE	SOMERS POINT, NJ	08244
479	108.01		912 NORTH SHORE RD	912 NORTH SHORE ROAD, LLC	547 SUNNY AVE	SOMERS POINT, NJ	08244
661	81		RAILROAD CORRIDOR	ATLANTIC CITY ELECTRIC CO R/E DEPT	5100 HARDING HWY # 100	MAYS LANDING, NJ	08330.0100
677	6		23 W MAPLESHADE LA	NEINSTEDT, KURT	19 SEDGWICK RD	TRENTON, NJ	08690
677	7		23 W MAPLESHADE LA	NEINSTEDT, KURT	19 SEDGWICK RD	TRENTON, NJ	08690
677 677	8 9		27 W MAPLESHADE LA	WEATHERILL, ELISABETH M	26 WILKIE BLVD	BEESLEYS POINT, NJ	08223
677	11		27 W MAPLESHADE LA 26 WILKIE BLVD	WEATHERILL, ELISABETH M	26 WILKIE BLVD	BEESLEYS POINT, NJ	08223
677	12		26 WILKIE BLVD	WEATHERILL, THOMAS H & ELIZABETH M WEATHERILL, THOMAS H & ELIZABETH M	26 WILKIE BLVD 26 WILKIE BLVD	MARMORA, NJ	08223
677	13		26 WILKIE BLVD	WEATHERILL, THOMAS H & ELIZABETH M	26 WILKIE BLVD	MARMORA, NJ MARMORA, NJ	08223 08223
677	14		22 WILKIE BLVD	FORD, HAROLD & CINDY	22 WILKIE BLVD	MARMORA, NJ	08223
680	1		808 LINCOLN AVE	CRUSE, BRIAN K & LINDA C	24 SOUTH DR	BEESLEYS POINT, NJ	08223
680	2		808 LINCOLN AVE	CRUSE, BRIAN K & LINDA C	24 SOUTH DR	BEESLEYS POINT, NJ	08223
680	3		22 HARDING AVE	GEARHART, STEPHEN & CHERYL	103 GREEN MEADOW LN	TELFORD, PA	18969
680	4		22 HARDING AVE	GEARHART, STEPHEN & CHERYL	103 GREEN MEADOW LN	TELFORD, PA	18969
680	5		22 HARDING AVE	GEARHART, STEPHEN & CHERYL	103 GREEN MEADOW LN	TELFORD, PA	18969
680	6		22 HARDING AVE	GEARHART, STEPHEN & CHERYL	103 GREEN MEADOW LN	TELFORD, PA	18969
680	7		804 LINCOLN AVE	TERRY, EDWARD C & MARCIA L	804 LINCOLN AVE	BEESLEYS PT, NJ	08223
680	8		800 LINCOLN AVE	MULLEN, PATRICK	800 LINCOLN AVE	MARMORA, NJ	08223
681 681	8 12		10 HARDING AVE	CHASE, LEO E & DIANE M	PO BOX 164	SEAL COVE ME	04674
681	14		807 LINCOLN AVE 807 LINCOLN AVE	DAVIS, MARC R & ELIZABETH G DAVIS, MARC R & ELIZABETH G	807 LINCOLN AVE 807 LINCOLN AVE	MARMORA, NJ	08223
688	1		609 NORTH SHORE RD	ZACCARELLI, JOSEPH S & GAIL	695 OLD SCHOOL HOUSE DR	MARMORA, NJ SPRINGFIELD, PA	08223
688	3		607 NORTH SHORE RD	SOUTHARD, DAVID E & RENEE J	607 NORTH SHORE RD	MARMORA, NJ	19064 08223
688	4		3 HIGHLAND AVE	WETZLER, SCOTT & HEATHER	3 HIGHLAND AVE	BEESLEYS POINT, NJ	08223
693	7.12		4 CEDAR HOLLOW CT	KERSHBAUMER, JEREMY & DANIELLE	4 CEDAR HOLLOW CT	MARMORA, NJ	08223
693	8		605 NORTH SHORE RD	ROBERTS, LUCRETIA I	605 NORTH SHORE RD	BEESLEYS POINT, NJ	08223
693	9		4 HIGHLAND AVE	BRAGG, VALERIEJ	4 HIGHLAND AVE	MARMORA, NJ	08223
735	52		321 ROOSEVELT BLVD	HILLSBORO REALTY LLC @M MC INTYRE	316 ROOSEVELT BLVD	MARMORA, NJ	08223
735	53		ROOSEVELT BLVD	NJ NATURAL LANDS TRUST	501 E STATE ST CN 404	TRENTON, NJ	08625
735	55.01		ROOSEVELT BLVD	COUNTY OF CAPE MAY	4 MOORE RD	CAPE MAY COURT HOUSE, NJ	08210
735	55.02		ROOSEVELT BLVD	BEYEL & BEYEL FAMILY LIMITED	501 ROOSEVELT BLVD	MARMORA, NJ	08223
735	55.03		ROOSEVELT BLVD	NJ NATURAL LANDS TRUST	501 E STATE ST CN 404	TRENTON, NJ	08625.0404
735	56 57		501 ROOSEVELT BLVD	BEYEL & BEYEL FAMILY LIMITED	501 ROOSEVELT BLVD	MARMORA, NJ	08223
735 735	57 58		517 ROOSEVELT BLVD 523 ROOSEVELT BLVD	COUNTY OF CAPE MAY	4 MOORE RD	CMCH, NJ	08210
735 735	58 62.02		611 ROOSEVELT BLVD	ALL SEASONS MARINA DEVELOPMENT GRO ALL SEASONS MARINA DEVELOPMENT GRO	1 OVERLOOK CIR	MEDIA, PA	19063
735	65		611 ROOSEVELT BLVD	ALL SEASONS MARINA DEVELOPMENT GRO	1 OVERLOOK CIR 1 OVERLOOK CIR	MEDIA, PA MEDIA, PA	19063 19063
736	34		MEADOW LAND	DEP	401 E STATE ST CN 412	TRENTON, NJ	08625
736	36		MEADOWLAND OFF PARKWAY		401 E STATE ST CN 412	TRENTON, NJ	08625
736	41		MEADOWLAND	TOWNSHIP OF UPPER	POBOX 205	TUCKAHOE, NJ	08250
736	43		316 ROOSEVELT BLVD	316 ROOSEVELT REAL ESTATE LLC	201 WILLARD AVE	STRATHMERE, NJ	08248
736	44		316 ROOSEVELT BLVD	316 ROOSEVELT REAL ESTATE LLC	201 WILLARD AVE	STRATHMERE, NJ	08248

736 736 736 45 ROOSEVELT BLVD TOWNSHIP OF UPPER PO BOX 205 TUCKAHOE, NJ 08250 46 ROOSEVELT BLVD PRINCETON HOLDINGS LLC 905 N KINGS HWY CHERRY HILL, NJ 08034 47 MEADOWLAND TOWNSHIP OF UPPER POBOX 205 TUCKAHOE, NJ 08250



# **UTILITY COMPANIES**

Atlantic City Electric Real Estate Department 5100 Harding Highway, Suite 399 Mays Landing, NJ 08330-9902

New Jersey-American Water Company, Inc. Attn: Operations Manager 3215 Fire Road Egg Harbor Township, NJ 08234

Comcast Cable 901 West Leeds Avenue Absecon, NJ 08201

South Jersey Gas Company 1 South Jersey Plaza Route 54 Folsom, NJ 08037

Verizon P.O. Box 4833 Trenton, NJ 08625

# UNDER NEW LAW, UTILITY AND CABLE COMPANIES MUST ALSO BE NOTIFIED

(N.J.S.A. 40:55D-1 ET SEQ)